WEST JOINT COMMITTEE 26 JUNE 2008

Subject: Alcester Town Plan

Lead Officer: Karen Johnstone

Contact on 01789 260332

Lead Member/

Portfolio Holder: Councillor S Beese

Summary

This report sets out the assessment of the Alcester Town Plan. Alcester Town Council adopted the Plan on 5 February 2008.

Recommendation

- (1) That the Town Plan is adopted as a local information source to offer advice to the relevant departments of Stratford-on-Avon District Council.
- (2) That the Town Plan is adopted as a material consideration in processing planning applications, in accordance with Policy COM.1 of the Local Plan Review.
- (3) That the Town Plan steering group, Town Council and the residents of Alcester, Kinwarton, and Arrow with Weethley parishes be commended for preparing their Town Plan and that they are encouraged to implement and review their Action Plan.

1 Background/Information

- 1.1 Town and Parish Plans are community-led projects identifying and surveying the assets, needs, opportunities, problems and solutions of a community. Through 'capacity' and 'consensus building', Parish Plans provide communities with a framework to take stock of the present and to plan for the future.
- 1.2 The momentum for Parish Plans is continually increasing, with many of the communities in the district having completed or in the process of undertaking detailed Parish Plans or Appraisals with associated recommendations and Action Plans. Further background information on the process is included in Appendix 5.

1.3 Background to the submitted Alcester Town Plan

1.3.1 At the request of the Alcester Town Council, a steering group was set up in Autumn 2005 to assist in the development of a new Town Plan to cover the parishes of Alcester, Kinwarton, and Arrow with Weethley. The Steering Group was formed following invitations to the other Parish Councils, Alcester clubs, schools, local businesses and churches. The Alcester Chronicle and Alcester Town website also ran an article and individuals responded. The Plan was funded by a Stratford District Council Parish Plan preparation grant, funding from the Town Council, and contributions in kind from many volunteers. The Town Council Newsletter and notices at community meeting places were used to report back on progress.

- 1.3.2 Initial information was gathered at the launch of the Town Plan process at the Annual Street Market with 64 responses received. Local youth leaders, helpers with organisations for the elderly, a local pupil and local employers also gave their views on major issues facing Alcester. This informed the design of a questionnaire sent to all households in the 3 parishes, and a Business questionnaire sent to all local employers.
- 1.3.3 The questionnaire was delivered to all 2,663 households in the 3 parishes and 721 completed questionnaires were returned, giving a response rate of 27% which is statistically sound for a community of this size. 28 responses were also received to the business survey.
- 1.3.4 The responses were analysed by an external consultant and a report picking out key issues was produced, with the full analysis attached as an appendix. The Town Plan steering group used this report to seek the views of key partner organisations including WCC, SDC, the police and local community groups. Following these consultations a draft Action Plan was drawn up to address the issues identified.
- 1.3.5 The draft Town Plan and Action Plan were presented at a public exhibition in January 2008 with Town Council representatives available to answer questions. The event was publicised in the local papers, on noticeboards and on the Alcester town website. 30 people attended during the day though no feedback forms were completed. The exhibition was then moved to Globe House for a week, with copies of the draft Plan and comments forms available.
- 1.3.6 The Town Council adopted the Town Plan on 5 February 2008. The Town Council has recently re-organised its structure to create committees formally responsible for different areas, so each item on the adopted Action Plan will be a regular item on the relevant Committee's agenda. Sub-committees and Champions from both the Town Council and the community will be adopted for more pressing issues, reporting back to the committees.

1.4 Alcester Town Plan findings

- 1.4.1 The findings of the Town Plan, which have informed the Action Plan, cover:
 - Essential Services
 - Community
 - Economy
 - Environment
 - Parking, traffic and footpaths.

The Town Plan has been prepared employing a range of community participation techniques including questionnaire surveys, public forums and a transparent process of reporting back to the community on progress. The process has generated a range of statistical and qualitative data that has informed the Action Plan and is a useful information source.

1.4.2 Suggested response: Endorse – that the findings of the Alcester Town Plan be endorsed as a true representation of the topics addressed by the Town Plan questionnaire.

1.5 Alcester Town Action Plan

- 1.5.1 Analysis and responses to the Action Plan are provided in Appendix 5, and the following analysis and comments should be read in conjunction with the Alcester Town Action Plan.
- 1.5.2 The policy position of the Stratford District Local Plan Review is generally supportive of the Action Plan points relating to planning, the environment and land use. The Stratford District Council Planning Service is currently

working on the early stages of a new Core Strategy which will set out a broad vision for planning and development in the district for the next 20 years. The Town Plan contains useful information that will be taken into account in the preparation process. The Stratford District Council Planning Policy team met the Alcester Town Council at the beginning of this process and intends to return to discuss issues at each stage.

- 1.5.3 The priority projects identified by the Vision for Alcester will help address Town Plan action points concerning youth facilities and tourism. Stratford District Council is able to take action on several other issues identified in the Town Plan, through measures including the SDC Play Strategy, Alcester Drainage Forum, and tailored transport schemes. The commitment to take forward delivery of housing to meet local needs is welcomed, and the District Housing Enabler and Stratford District Council Housing Services will work with the Town Council and other partners.
- 1.5.4 Some of the actions have already been progressed by Alcester Town Council, for example in establishing communication with the Police through Alcester PACT.

2 Options available to the Committee

- 2.1 A) Adopt the Town Plan fully: This is a good, well-prepared Town Plan that would be a valuable local information source and material consideration.
- 2.2 B) Adopt parts of the Town Plan: If there are any concerns with certain aspects of the Town Plan, this option would allow Stratford District Council to use selected aspects of the Plan in its decision making and as a local information source. No reasons have so far been identified to make this option necessary.
- 2.3 C) Not adopt the Town Plan: Stratford District Council would miss the opportunity to adopt a useful source of local information, and a material consideration to aid planning decision-making.

3 Members' Comments

3.1 Cllr Bowring gave the following comment: "The Plan is a high quality document, and I'm pleased that none of the recommended actions are 'not supported'.

4 Implications of the proposal

4.1 Legal/Human Rights Implications

4.1.1 If adopted, the Town Plan will become a material consideration to be taken into account when determining planning applications. The Plan does not conflict with Stratford District Council's policies.

4.2 Financial

4.2.1 Projects developed through this Town Plan may need funding to take them forward and the recommendations contained in this report should be contained within existing budgets. The District Council operates a Community Grants Scheme aimed at funding these types of projects, and the Community Grants team may be able to help search for appropriate funding sources. It is hoped that the Town Council and local residents will consider and pursue funding in order to develop their identified action points.

4.3 **Environmental**

4.3.1 Many of the actions within this Town Plan aim to increase the sustainability of life within the town by reducing the need to travel to access activities and services.

4.4 Corporate Strategy

4.4.1 The Town Plan is a useful source of information about local community perception of their locality. The Stratford District Community Plan and the Stratford District Council Corporate Strategy support the range of topic areas and policies in the Action Plan. The Town Plan also complements and helps move forward the District Council's Agenda 21.

4.5 **Equality Impact Assessment**

4.5.1 The consultation for the Plan provided everyone within the community with an opportunity to comment.

5 Risk assessment

- 5.1 The actions recommended within this report are to commend those involved in the preparation of the Town Plan, adopt the Town Plan as a local information source and adopt it as a material consideration. There are no identified major risks associated with these actions.
- 5.2 Choosing to not adopt the Town Plan would risk losing the chance to adopt a valuable source of local information and a useful material consideration to aid planning decision-making.

6 Conclusion

- 6.1 The Town Plan Steering Group, the Town Council and residents of Alcester, Kinwarton, and Arrow with Weethley should be commended and congratulated on completing their Town Plan, and are encouraged by Stratford District Council to implement and periodically review the Action Plan.
- 6.2 The Alcester Town Plan is a good example of how a community can prepare a Plan that is both a good source of local information and provides a sound basis through the Action Plan to address the needs and aspirations of the community.

Pat Reid HEAD OF PLANNING SERVICES

Background papers:

Alcester draft Town Plan final report September 2007 Alcester draft Action Plan 2008-12

Stratford District Community Plan; the future to 2015 Stratford-on-Avon Local Plan Review 2006 Stratford-on-Avon District Council Corporate Strategy 2008-12

Guidance for the Assessment of Parish/Town Plans

1.1 In assessing Parish Plans, the following considerations should be taken into account:

Evidence and extent of research work to justify conclusions. Evidence and extent of analysis related to conclusions. Public involvement and endorsement at local level.

Level of implementation available to District Council services, (e.g. the District Council Planning Authority, Leisure and Arts etc.).

Conformity with District Council's policies, (e.g. Planning policies etc.).

- 1.2 The above five criteria will enable the production of recommendations regarding the acceptance of each of the Parish Plan's detailed conclusions and Action Points.
- 1.3 A response to each of the detailed conclusions and Action Points will be one of the following:

(A) ENDORSE

The specific recommendation will be accepted and taken into account on the decision making of the District Council. (For example, "Small scale development with a 'craft' emphasis should be looked at sympathetically").

(B) ACTION

The specific recommendation will be accepted in principle and, subject to financial, procedural and legal constraints, implemented by or with the support of the District Council. (For example, "A social housing scheme of ten units on land next to the Green should be provided").

(C) INVESTIGATE

Further information to be obtained by the Parish/Town Council or other agency may be required in order that the District Council may establish if the specific recommendation can be supported. (For example, "An existing Conservation Area should be extended").

(D) SUPPORT

The specific recommendation relates to a matter which is not the responsibility of the District Council. However, the proposal is supported and will be forwarded to the appropriate authority. (For example, "Traffic calming measures are required and the County Highway Authority should prepare a scheme").

(E) NOT SUPPORTED

The specific recommendation relates to a matter which is in contrary to the policy of the District Council or is beyond the powers of the authority or that insufficient and/or unsatisfactory information has been submitted to substantiate their commendation. (For example, "No development of any kind should take place within the settlement").

This page has been left intentionally blank

Further Background Information

- 2.1. Communities produce Parish Plans for a number of reasons:
 - To increase the awareness of community issues, foster community spirit and encourage a sense of pride;
 - To act as a strong basis for local action (the Action Plan);
 - To collectively represent the views of residents, to positively influence others to the benefit of the community.
- 2.2. In the 1980s the concept and practice of Village Appraisals first emanated nationally from the Rural Development Commission in conjunction with the Countryside Commission.
- 2.3. Nationally, Parish Plans have a role to play within the 'modernising Local Government' agenda, for example, shaping local services, public participation, decision-making and greater democratic legitimacy.
- 2.4. One of the aims within Chapter 12 of the Rural White Paper (Our Countryside: the future A fair deal for rural England) includes involving people living in rural areas in developing their community, safeguarding its valued features and shaping the decisions that affect them developing a vision for the future. Parish Plans are a recognised method of achieving this aim.
- 2.5. In line with guidance from the Countryside Agency issued in August 2000 ('Planning tomorrow's countryside', advice to local planning authorities, government and developers on how the planning system should operate and evolve), Parish Plans are a recognised community planning method to help achieve key objectives. In March 2003 the Countryside Agency produced detailed guidance for parish and town councils on the preparation of Parish and Town Plans.
- 2.6. Policy RA3 in the Warwickshire Structure Plan 1996-2011 encourages local planning authorities to use 'Appraisals' when establishing the views of local communities and when identifying local housing and industrial development need.
- 2.7. Stratford-on-Avon District Council is committed to the encouragement of Parish Plans as a means of identifying local issues and will respond to them positively. Much faith has been placed by the Government, the County Council and the District Council on local appraisals and their role in assisting the formulation of strategic policy.
- 2.8. Parish Plans can now play a broader role within the production of the statutory Community Plan for Stratford District.
- 2.9. The recommendations and Action Plans can both inform and help deliver the Rural Strategy for the Stratford-on-Avon District.
- 2.10. Policy COM.1 of the Stratford-on-Avon District Local Plan Review 2006 states:

"The views of the local community as expressed preferably in a Parish Plan (or equivalent) or in its absence an alternative source of reliable evidence, will be fully taken into account in the planning process. In particular they will be used:

- To help assess the merits of schemes promoted by communities to meet needs which they have identified;
- As a material consideration in the determination of planning applications and to assist in identifying the scope and nature of associated planning obligations which might be sought; and

• To identify opportunities for environmental and other forms of enhancement.

In the case of Main Rural Centres and Local Centre Villages only, as defined in Policy STR1, small scale schemes which meet housing (particularly affordable housing) and employment needs will be encouraged in this way..."

- 2.11. Nationally, Parish Plans are broad, holistic documents addressing local issues at a local level. Whilst in this District 'appraisals' have had a close association with planning, they are no longer 'planning-led'. Parish Plans address both planning and non-planning related matters and this is reflected in their assessment at Committee.
- 2.12. Parish Plans can and do act as a tool to assist in giving many of the services provided by the District Council greater community focus. Vice versa, many of the services provided by the District Council can and do feed into the Parish Plan process creating more informed Action Plans.

Summary of key action points

Abbreviations SDC= Stratford District Council

WCC= Warwickshire County Council

PACT= The 'Partners and Communities Together' initiative which provides a forum for local people to raise issues with the police and assist in local problem solving.

Parish Plan Action	SDC Proposed Response
Essential Services - Police	
Police Station not open 24hrs per day: Raise with Police through PACT to provide a better communication facility.	Support – the Community Plan seeks to reduce crime and the fear of crime. The community has already started
Insufficient police presence in the town: Raise with Police/PACT to improve confidence. Continue to support Neighbourhood Watch scheme.	addressing these actions through the local PACT group.
Anti-social behaviour: improve police presence and surveillance facility.	
Poor transport provision to hospitals: raise with PCT/volunteer groups.	Support and action - Residents may be interested in the Volunteer Centre's Medical Journeys schemes which help people with transport needs. SDC is a partner in the schemes. We can supply the Town Council with an article advertising the schemes for inclusion in their newsletter. For further information phone Clarissa Roberts on 01789 262886. The Community Plan aims to support individuals by increasing the number of
	people using tailored transport schemes.
Flooding and drainage problems: Refer problems to the SDC Drainage Forum and Community Resilience.	Action and support – SDC Environment Services has established a Drainage Forum for Alcester bringing partners together to draw up a Flood Recovery Plan. This is identifying factors contributing to the floods last summer and generating an action plan of prioritised actions. The Town Council will be an important source of information for this. Decisions over installation of physical flood defences are taken by the Environment Agency.
Essential Services – waste and	

Parish Plan Action	SDC Proposed Response						
recycling							
Insufficient recycling facilities in the town: identify possible sites and press SDC for collection.	Action – From August 08 the SDC will be operating a new waste service providing doorstep collection of all recycling including plastic, cardboard and green/food waste. SDC will welcome feedback once the new scheme is established.						
Essential Services – health							
Problems with access to doctors: raise with local doctors. Problem with access to hospitals: raise with PCT.	Support – these action points can be supported. It is suggested that the Phillis service may help to address the low levels of satisfaction with home help identified by the Town Plan. This is a free WCC service which aims to assess what sort of support is needed for an older person and then, working with partners, identify the services to best help them. For more information contact Denise Dewis, Team Manager, on 01926 731142.						
Essential Services - Education							
Adult education should be improved: establish what is needed and raise with WCC - Set up local community steering group.	Support – the action point can be supported as the Community Plan seeks to increase the number of adults taking part in learning activities. The Adult and Community Leaning Service at WCC are supportive of further research by the community to inform future provision. It is suggested that the Town Council/community steering group discuss with Julia Wakefield, Adult Learning Area Manager for South Warwickshire, before undertaking any further survey work in order to make the results as useful as possible (tel 01926 413608). A Developer Worker within her team may be able to provide support to the group. The Service also intends to increase publicity of existing courses in Alcester through a brochure and website for the next academic year.						
After school clubs and holiday play schemes should be improved: raise with WCC and providers. Contact Vision for Alcester re SDC new play strategy.	Action – SDC's Play Strategy will result in the new provision of activities after school hours in 12 settlements including Alcester. The Strategy will also provide holiday play schemes.						

Parish Plan Action	SDC Proposed Response
Essential Services – Community	
Facilities for 17-25 age group poor: raise with 'Vision for Alcester' and with providers. Urgent youth club provision needed and is being addressed by the Multi Agency Task Group (reps from Alcester and Studley working with Youth Directorate WCC) with projects such as the Alcester Youth shelter.	Action - A priority for Vision for Alcester (supported by SDC funding and staff resources) is the Conway Fields Recreation project which will provide improved facilities for youths.
Facilities for up to 16 age group poor: raise with 'Vision for Alcester' and with providers.	Action - A priority for Vision for Alcester (supported by SDC funding and staff resources) is the Conway Fields Recreation project which will provide improved facilities for youths.
Poor state of pavements: raise with WCC.	Support – This action point can be supported and discussions are already in progress with WCC Highways.
Problems with speeding traffic: raise with WCC/ Police/ PACT	Support – the Community Plan seeks to reduce the number of road traffic accidents in the district.
Requirement for more sheltered and adapted housing: raise with WCC and with SDC especially in terms of Local Development Framework.	Investigate/action – planning policies in the adopted District Local Plan support development to meet an identified local need. The Planning Service is currently working on the early stages of a new Core Strategy which will set out a broad vision for planning and development in the district for the next 20 years. The Planning Policy team met the Alcester Town Council at the beginning of this process and intends to return to discuss issues at each stage. They intend to use documents such as the Town Plan to inform the preparation of this document.
Essential Services – Community life	
Request for more flowers and planting in public areas: raise with SDC and Alcester in Bloom.	Support/action – SDC currently supports Alcester in Bloom through grant funding.
Lacking a swimming pool: raise with local schools and SDC (who have no policy to supply one).	Support – SDC Sport and Leisure Services suggest that a local school may have a swimming pool which could be opened to the public and would support the action by the Town Council to open negotiations. The Town Plan Steering Group have been advised that according to the Sports England

Parish Plan Action	SDC Proposed Response
	facilities planning model there is already a sufficient provision of swimming pools in the district (as opposed to some other types of facility) so SDC has no plans to build a new swimming pool in Alcester.
Essential Services - Housing	
Need for low-cost and rented accommodation (see also environment section): discuss with providers and contact SDC to discuss housing needs in context of the Local Development Framework.	Endorse and action - Policy COM.1 of the Stratford District Local Plan allows for the provision of local occupancy housing on the basis of an identified need. SDC and the Rural Housing Enabler are keen to support the Town Council in this work.
	Looking to the longer term, the SDC Planning Service is currently working on the early stages of a new Core Strategy which will set out a broad vision for planning and development in the Stratford district for the next 20 years. The SDC Planning Policy team met the Alcester Town Council at the beginning of this process and intends to return to discuss issues at each stage. They intend to use documents such as the Town Plan to inform the preparation of this document.
Economy	
Problems with finding suitable employees (skills/experience/abilities): Identify issues and raise with local employers and Chamber of Trade - SDC Vision for Alcester.	Support – The Community Plan aims to ensure people have the skills necessary to obtain employment. The aims of the Vision for Alcester support this action point however the identified projects for this year do not specifically address this issue. The Learning and Skills Council and Advantage West Midlands may be useful contacts.
Problems with enlarging premises or relocating in Alcester due to lack of available sites: contact employers and raise with SDC in context of Local Development Framework.	Investigate /action – the SDC Planning Service is currently working on the early stages of a new Core Strategy which will set out a broad vision for planning and development in the district for the next 20 years. The SDC Planning Policy team met the Alcester Town Council at the beginning of this process and intends to return to discuss issues at each stage. They intend to use documents such as the Town Plan to inform the preparation of this

Parish Plan Action	SDC Proposed Response
	document. It should be noted that the countryside around Alcester is within the West Midlands Green Belt, meaning that national planning policy requires very special circumstances to justify development causing any harm to the character and openness of the area.
Make Alcester more attractive to visitors and tourists: Town Council to consider options and raise with Vision for Alcester/ Better Welcome projects.	Action - A priority project for Vision for Alcester (supported by SDC funding and resources) is the creation of a Heritage Trail/Riverside Walk in Alcester which will be attractive to residents and tourists. If the bid is successful, the Better Welcome (supported by Advantage West Midlands) will support this project too.
Parking, Traffic and Footpaths	
Lack of parking in the town: continue discussions on providing additional parking facilities and residents parking schemes.	Investigate – The Head of SDC Community Services has already been in discussion about this, and explained that SDC is not prepared to provide further parking spaces as this has been proven in other centres to have no effect on availability of parking through the day. Two solutions that have been proven to work are small charges and limiting maximum stay and SDC would be prepared to help implement these. A Parking Strategy is being prepared for the whole district and the Town Council has been consulted on it. Other suggestions include promotion of a car sharing scheme through the Town Council website, and discussions with WCC Safer Routes to School (01926 412252) and WCC cycling officer (01926 410410).
Speeding/ more speed control measures: Discuss with WCC/Police/PACT	Support – the Community Plan aims to reduce road traffic accidents in the district.
Pavements are poor, particularly for the disabled: raise maintenance with WCC.	Support – This action point can be supported and discussions are already in progress with WCC Highways.
Environment	
Need to identify sites for future housing needs: raise with SDC Planning Services in context of Local Development Framework.	Endorse and action - Policy COM.1 of the District Local Plan allows for the provision of local occupancy housing on the basis of an identified need. Stratford District Council and the Rural

Parish Plan Action	SDC Proposed Response
	Housing Enabler are keen to support the Town Council in this work.
	Looking to the longer term, the SDC Planning Service is currently working on the early stages of a new Core Strategy which will set out a broad vision for planning and development in the district for the next 20 years. The SDC Planning Policy team met the Alcester Town Council at the beginning of this process and intends to return to discuss issues at each stage. They intend to use documents such as the Town Plan to inform the preparation of this document.

Alcester town plan

Final Report

Alcester Town Council Globe House Alcester Warwickshire B49 5DZ

28 September 2007

contents

1. Introduction	1
2. Alcester	2
3. Essential services	4
4. Community	6
5. Economy	12
6. Environment	14
7. Parking, traffic & footpaths	15
Appendices	
A1. Town plan questionnaire – analysis of results	
A2. Business Survey	

introduction

The last Town Plan was prepared over seven years ago in 2000.

At the request of Alcester Town Council, a similar community led steering group was set up in Autumn 2005 to assist in the development of a new Town Plan.

In order to inform the development of the Town Plan preparatory work was undertaken involving:

- Asking residents their views on the major issues facing Alcester
 64 responses were received.
- Discussions with local employers.

In light of this initial analysis a Household Questionnaire and Business Survey were put together in Spring 2006. The Household Questionnaire was delivered to every household and the Business Survey to every local employer in the Parishes of Alcester, Kinwarton, Arrow and Weethley.

The Household Questionnaire was completed by 721 of the 2,663 households, amounting to over one-quarter (27%) of all households.

The replies have been analysed (the full analysis is attached as an appendix) and are summarised below. This key document sets out what services and facilities the people of Alcester want improved and important features of the locality that they want to be retained.

The Plan will be forwarded to relevant authorities and partner organisations for their consideration - and subsequent

incorporation - within their own policies and actions.

Key partner organisations whose views will be sought on this draft Plan include:

- Warwickshire County Council
- Stratford-on-Avon District Council
- Warwickshire Community Council
- Police
- Local community groups
- Other interested bodies

Following these consultations on the draft Plan, a separate Action Plan will be drawn up and incorporated into this Plan by the Town Council.

The finalised Town Plan will provide a basis for :

- priorities and policies
- resource allocation
- influencing the actions of other partner agencies
- considering the need for new initiatives
- bidding for funds to improve local facilities.

The Steering Group has worked for two years to reach this point. I would like to thank them and the support provided by the community and local businesses in assisting with the Plan. This provides a clear and effective statement of the opinions and aspirations of the community of Alcester.

Chair of the Steering Group

Councillor Nina Knapman

alcester

The small, historic town of Alcester is located in south-west Warwickshire. The area is mainly rural, situated some 9 miles to the west of Stratford-Upon-Avon and 7 miles to the south of Redditch.

The town has pre-Roman origins and many artefacts from the Roman occupation are displayed in the Town's Museum. While Alcester has grown rapidly in over the past 40 years it retains its individual small town character.

The town is a focal point for the surrounding rural communities. It provides jobs, housing, community facilities and local services.

Local services are largely concentrated in, or adjacent to, the High Street. The central core of the town is a conservation area and contains numerous listed buildings.

The pace of construction has slowed in recent years, with few development opportunities within the town boundary.

The Alcester Bypass was completed in 1990 and takes through-traffic to the western and southern sides of the town with associated environmental benefits.

For the purposes of this Plan, the area is sub-divided into:

- 1. Alcester
- 2. Oversley Green
- 3. Kinwarton
- 4. Arrow
- 5. Kings Coughton

Collectively these areas comprise the parishes of Alcester, Kinwarton, Arrow and Weethley.



















Special character

Alcester can be traced back to pre-Roman times. It received a Royal Charter to hold a market in 1274. Alcester remains a small, historic, Middle England market town.

Ethnically it is mostly white and Christian. The representation of ethnic minorities is small but growing, with a recent influx of labour from Eastern Europe working in agriculture and hospitality sector.

The economy comprises a diverse mix of sectors and firm sizes. Key employers include manufacturing, distribution, hotels & restaurants, local retail / business services and public administration.

Unemployment is low and the economy shows a high degree of 'self-sufficiency', with the majority working in Alcester and the County.

Tourism is key to the future, building on a distinctive natural environment, the many buildings of historic and architectural merit, two major local visitor attractions and sites of archaeological interest.

It also provides a focus for much civic and community activity, with a significant number of high profile events staged in the Town.

The small size of the town, easy access to town and countryside contribute to the feeling of a close knit community, proud of its heritage and traditions.

This is further reflected in the variety of clubs, societies, groups, classes and the significant community 'asset base'.

Not surprisingly, the community was highlighted as the most important factor to local people.

essential services

Police, fire and ambulance

There was a low level of satisfaction with police services with only 22% rating services as good compared to 30% who felt that they were poor. Seven respondents noted that the police station is not open 24 hours a day and felt that there is insufficient police presence in the town. A high proportion of respondents (62.4%) felt unsafe in certain areas, notably Hopkins Precinct.

Community safety remains a priority, having been identified as a key issue in the Town Appraisal 2000. This reflects a wider national problem with antisocial behaviour publicised in the national press. Locally and nationally, it appears largely associated with a mixture of petty crime, largely relating to vandalism and drunkenness in and around the town centre. A high proportion of respondents (nearly half), have been personally affected by vandalism or drunkenness in the past 18 months.

The service provided by the fire service team was rated as good by 57% of households. The ambulance service was also rated good by 38.6% of respondents, although there was a considerably lower rating for hospital transport, with just 19% considering these services to be good.

Utilities

While the full range of utilities are provided in and around Alcester (electricity, gas, water and sewerage services), concern was expressed by a number of respondents about the need for better drains & the need to address the flooding of the River Arrow. In the main, respondents were satisfied with the state of street lighting, although there are clearly variations across the Plan area as a much high proportion of respondents in Kings Coughton thought that street lighting was poor (38% compared with 11% overall).

Waste and recycling

The Town Appraisal 2000 previously identified high levels of satisfaction with refuse collection and recycling services. As well as general waste, the district council collects glass, cans, paper/card and garden waste. Collection of plastics / plastic recycling facilities would also be welcomed (17 respondents). Over half of respondents further noted they would use a bottle bank, garden waste skips, newspaper, clothing and can banks, if provided. Some people would like to see some more dog and litter bins.

Public transport

Of the 243 respondents, frequent usage is low but very important to this minority of residents, including some for whom it is the main mode of transport to work. A very high proportion of respondents of all ages make occasional use of public transport, mainly for shopping and other social / leisure pursuits.

Health and welfare

The area is served by two local medical centres providing a range of clinical and health care services. The Questionnaire asked respondents to identify whether they experienced any difficulties in getting to a range of health services. This identified significant access issues notably in relation to:

- Doctors 90% have problems accessing often or occasionally
- Hospitals 84% have problems accessing often or occasionally
- Dentists 77% have problems accessing often or occasionally

A further 6 respondents noted that there is no NHS dentist in Alcester.

Respondents were further asked to rate a range of medical services, where they had been used in the past 12 months. This indicated a very high level of satisfaction overall. Summarising results for respondents who had an opinion, the ambulance service had a very high satisfaction rating (97% rated services as good or reasonable); most other services rank highly (doctor, district nurse, health visitor, maternity care, meals on wheels).

Levels of satisfaction were much lower for home help (21% rated as poor), counselling (36% rated as poor) and physiotherapy services (34% rated poor).

Education

There are a number of educational institutions in Alcester, namely:

- Alcester Grammar School
- Alcester High School
- St Benedicts RC High School
- St Nicholas C of E Primary School
- Our Lady's Catholic Primary.

In terms of importance to the community, over one-fifth (21.6%) of respondents highlighted the importance of schools to their household.

Overall, households completing the survey have 236 children in education, from nursery to secondary school: 34 in nursery; 88 in primary and 111 in secondary; and 3 in other.

In relation to the development of educational services in the area some clear priorities emerged, with overwhelming support for more adult education (66% of respondents); 47% want after school clubs (further discussed below); and 38% want holiday play schemes.

There was little support for additional nursery school / playgroup provision. The Advantage Alcester 'Healthcheck', although somewhat dated (2002), also noted that Alcester is fairly well served in respect of pre-school education.

community

Population profile

The 2001 Census indicates that the Parish of Alcester had a population of 6,214 (52.6% female / 47.4% male), living in 2,663 households. Average household size is 2.31. The average age of the community is 40.2 years (UK=38.8). The population is largely white (97%), with a small ethnic minority population (of Irish, Indian, Bangledeshi, African, Carribean and Chinese). 31.2% of households are lone person (17.7% lone pensioners), 38.9% married couples, 8.5% co-habiting, 7.6% lone parents and 3.9% other.

Socio-economic characteristics

While South Warwickshire is affluent there are small pockets of deprivation, including localised concentrations in and around Alcester. National deprivation statistics are prepared by the Department for Communities & Local Government (DCLG). The Index of Multiple Deprivation (IMD 2004) comprises an overall index score (IMD) plus the following seven 'domains':

- Income
- Employment
- Health Deprivation and Disability
- Education, Skills and Training
- Barriers to Housing and Services
- Crime and Disorder
- Living Environment

Comparing Alcester IMD 'scores' relative to those for other 'Super Output Areas' (SOAs) in the wider Stratford District indicates:

- SOAs in Alcester rank 2nd and 5th most deprived of the total 71 SOAs in Stratford-Upon-Avon District
- Income Deprivation SOAs in Alcester rank 1st and 2nd most deprived of the 71 SOAs in the District
- Employment Deprivation SOAs in Alcester rank 4th and 5th most deprived of the 71 SOAs in the District
- Skills and Training Deprivation SOAs in Alcester rank 1st and 5th most deprived of the 71 SOAs in the District.

These parts of Alcester also perform poorly on a range of health indicators (life expectancy, illness and disability, mental health, emergency admissions to hospital) relative to the rest of the District.

Examining deprivation in Alcester relative to the wider national picture indicates that some of its most deprived areas also fall within the 'top 15% of most deprived areas in England', notably for education and barriers to housing and services - the latter underlining problems of housing affordability.

In terms of income deprivation, Alcester has areas that are the most deprived locally and also nationally fall within the top 30% of most deprived areas in the country.

In parts of Alcester around one-fifth of the population is on benefit, mainly concentrated in Ten Acres and the Conway Estate area of the town. The latter lies to the north of the River and is a well established former Council Estate. It contains a mixture of family houses with gardens, sheltered bungalows for older people and some flats. Around the edge of the estate is newer development of mainly one and two bedroom houses and bungalows.

While it has not been possible to isolate questionnaire responses based on income, previous work has highlighted the more limited opportunities available for low income groups in the town.

While the Health domain indicates Alcester suffers less from health deprivation than other parts of the country, nevertheless it is a key issue for certain neighbourhoods. Both the 2001 Census (1,040 persons) and the Town Plan questionnaire (116 persons) identify 16.7% of the population that suffer from a limiting long term illness (6.7% of working age), most resident in Alcester.

The Census further indicates that 7.6% of the population's health was thought to be 'not good'. This has implications for the wider community with 9.3% of the population required to act as unpaid carers.

Young people

The 2001 Census indicates that there were some 775 young people aged 10-19 living in the Parish of Alcester, around 12.5% of the total population.

The questionnaire identified a number of issues facing younger people. Nearly two-thirds (65%) of respondents are of the view that facilities for the 17-25 age group are poor and nearly half (45%) felt facilities for children up to 16 are poor. These appear to be significant increases on the comparative responses for the Town Appraisal 2000.

This echoes the results of a 2001 report into community needs in Alcester.¹ This report also highlighted the lack of provision for children and young people along with expressed interest in improved youth and after school club provision, a skate park and interest in a cyber café.

Schools and jobs are generally more important to younger age cohorts and the general environment less so. This is further reflected in terms of the improvements with the greatest potential to improve Alcester. Younger age cohorts (25-44), generally placing far greater priority on further investment in children's play areas and less in for example cultural facilities.

-

¹ Alcester Opportunities Group. A Report into Community Needs in Alcester. Warwickshire Community Education Service, September 2001.

Older people

Approaching one in four (22.9%) of the population is aged 60 or over. Many of them take part in local organisations and clubs. Local volunteers (often senior citizens themselves) deliver meals on wheels, and drive the sick to hospitals, doctors, the shops, family and friends.

Health and access issues are particularly important to this age cohort. For example, there is a strong age dimension to the views of respondents as to how user-friendly the pavements are for the disabled, pushchairs or wheelchairs. Here some 40%+ of respondents aged 65+ thought the state of the pavements for the previously mentioned groups is poor.

Interestingly, there is no clear correlation between public transport use and age, perhaps indicating the key factor here is income.

Older people expressed greater concern regarding speeding traffic. Analysis by age group indicating quite a clear correlation between increasing age and perception that speeding traffic is a problem in Alcester. The proportion responding positively to this question rising from 43% for the 25-44 age cohort to 76% for the 85+ cohort.

Not surprisingly, health problems increased with each age cohort: one-third of the 75-84 age group having a health problem / disability that affects their daily living, this proportion rising to over two-fifths for the 85+ cohort.

The responses further indicate the specific needs of the elderly, notably in relation to housing. Here much higher proportions of people expressed the need for more sheltered and adapted housing. Elsewhere, responses indicate that access to most medical services was felt to be reasonable, notwithstanding the concerns previously noted concerning home help, counselling and physiotherapy services.

The satisfaction ratings in respect of local social facilities for the over 60s among this specific age cohort are also uniformly high.

In general, older age groups rated the environment as the most important affecting their quality of life. In terms of improvements to Alcester older age cohorts prioritised more flowers/shrubs and tidier shop fronts. The importance of seating is strongly related to age.

Communications

Previous discussions have revealed that many people were unaware of the range of services and facilities offered through the Town. Local services were seen as poor at communicating the services they had to offer.

When respondents were asked about the amount of information available about what's going on in the Alcester area, 9% felt information provision is poor. This is a significant fall from the 2000 Town Appraisal, where the comparative figure was 19%. 4 respondents specifically noted the need for a public notice-board in the town centre and one mentioned the possibility of a town website.

Community life

Alcester is perceived to be close-knit community. There are numerous community clubs, societies, groups and classes. Alcester has also long been the meeting place of different Christian movements.

For most, community life in the locality tends to revolve around faith buildings (Church House, Our Lady & St Joseph Parish Hall), local pubs and shops, schools and community facilities. The latter includes Globe House (museum & library), Greig Memorial Hall (leisure centre), several community centres, playing fields, clubs and voluntary services.

Improvements to social facilities that would most improve Alcester included more flowers (90 respondents thought this to be the greatest potential improvement) and more seating (96). A further 97 identified a Swimming Pool as the greatest potential improvement. Other potential improvements identified included children's play area and leisure centre.

Community meeting places in Alcester											
The Greig Hall	Town Hall	Jubilee Court									
Trades & Labour Club Alcester Opportunities	Methodist Church	Catholic Church Baptist Church									
Malt Mill Lane Community Centre Scouts & Guides Moorfield Road	Alcester Rugby Club, Kings Coughton Globe House	St Benedicts RC School St Nicholas School									

Previous studies have noted the: 'significant community asset base of buildings to support traditional services and facilities for the local community'²

Town events

Alcester has also developed a reputation for a number of events which draw the community together and bring the town to life. Local events include:

- Alcester Court Leet events Annual Mop, Annual Street Market, Town Criers. St Nicholas Christmas Fair.
- Arts events Alcester Folk Festival, Forest of Arden Arts Festival, Alcester Male Voice Choir events, Victoria Silver Band.
- Parades Pancake Day race, Easter Day & Remembrance Day Parades.

In addition, events are staged at the two major attractions in the local area – Ragley Hall and Coughton Court.

_

² WSP Development. Alcester Market Town Initiative: Final Report. March 2003.

Local services

Alcester is a 'picturesque' town, with many historical buildings. Free car parking is provided in the centre of Alcester. It is easy to access the centre of town. This contributes to the feeling of a 'close knit' community.

Shops

Alcester is distinguished by a large number of independent, small shops, albeit there is a limited amount of speciality retailing.

Residents like to shop in Alcester to help support local shops and general convenience. Over a third mentioned the social contact arising from shopping locally.

There has been a longstanding concern with the closure of traditional shops / convenience stores and growth of charity shops, estate agents, takeaways etc.

Pubs

Alcester has a number of traditional coaching inns. These provide attractive places to eat and drink in an historic atmosphere. In the High Street this includes the Royal Oak, Three Tuns, the Bear, The Turk's Head and Hollybush Inn. Elsewhere, Angel House has associations with Queen Victoria.

Globe House

Globe House provides a one-stop shop for the District Council and Town Council facilities. It also includes the local museum.

Greig Centre

The Town's major leisure facility with sport hall, courts and gym; it is used by numerous clubs, societies and community groups.











Housing

Alcester provides a significant mix of housing including detached, semidetached and terraced homes. The 2001 Census indicated that 68.3% of housing is owner occupied, and 18.9% rented from a housing association, 1.5% rented from a local authority and 7.2% from a private landlord. Most rented property is located in Alcester in areas such as the Conway Estate.

Overall the population is relatively 'settled', with around 85% of respondents having lived in the area for 5+ years. Nearly two-thirds of respondents have lived locally for 16+ years.

A flavour of the extent of housing need has been gauged in the questionnaire, with some 9.5% of respondents indicating that there is either an individual in the household / or the whole household, currently in need of alternative accommodation. This proportion rises to 25% in Arrow, albeit the absolute number is low. The main reasons given for the difficulty in moving to the accommodation needed included: the cost of moving and the availability of homes to rent or buy. The majority (61%) wish to move within Alcester.

Asked whether there is a need for more accommodation in the Alcester area:

- 26% of the respondents felt there was no need for additional accommodation in any of these categories
- The remaining 74% of respondents felt most strongly about the need for low cost sale accommodation: 33% felt more was needed, 28% felt there should be restricted sales to locals, and 26% wanted more Local Authority / Housing Association rentals.

Community safety

Although in national terms the IMD indicates Alcester is less deprived than many other areas, community safety / fear of crime is identified as a major issue in the survey. This is reflected in the high proportion of respondents (62.4%) who felt unsafe in certain areas, notably Hopkins Precinct (where 54% of respondents felt unsafe / 13% respondents felt unsafe in the High St).

A frequent and longstanding complaint is the number of young people 'hanging around' the streets, mainly around the Precinct. Previously, concern has been expressed that pubs are attracting some anti-social youth behaviour causing problems in / around the High Street in the evening/night-time.

A high proportion of respondents (nearly half), have been personally affected by vandalism or drunkenness in the past 18 months. 57 (12%) of respondents experienced theft and 13 (2.8%) had been mugged in the past 18 months.

New projects...

While a range of suggestions are made in terms of future improvements to Alcester, the overwhelmingly most important related to better security mentioned by 276 (61%) of respondents. This holds true regardless of age.

economy

A distinction needs to be made here between the economy of Alcester (ie. businesses / workplaces based in Alcester) and the resident labour force (ie. people who live locally but may not work locally). The difference between the two usually made up of a mix of commuting and unemployment.

Local economy

The economy contains a robust mix of sectors and size of firms. Key sectors include manufacturing, distribution, hotels & restaurants, public administration and local retail / business services. Local services are based mainly in the town centre, with most industry based on the estates at Arden Forest (major employment area), Kings Coughton and the high-technology innovation centre at Minerva Mill. The latter has start-up incubation units. The town has a tourism profile based in large part on the profile of the two local attractions: Ragley Hall (a 17th century house and home of the Marquess of Hertford) and Coughton Court (a 15th century house owned by the National Trust but managed by the Throckmorton family).

Labour force

The 2001 Census states there are 3,076 people aged 16-74 in employment. The District tends to have low unemployment rates vis-à-vis the region/nation.

- Male employment the majority (56.7%) are in full time employment, with just 2.9% part-time. Unemployment is put at 2.8% or just 60 people.
- Female employment this is more evenly split (24.4% PT / 32.3% FT), with female unemployment put at 1.8% or just 40 people.
- 425 (13.8%) of employed people are self-employed.

Of the working population, many (1,314 / 29.8%) have no qualifications.

Respondents to the survey indicated that the main place of work is in the Alcester area (33%), or elsewhere in the County (27.7%). There is a significant amount of working at home (9.6%). 23.4% commute out of the County to work – mainly the conurbation. While it is not surprising to find that the vast majority (79%) of people travel to work by car / van, interestingly the next most popular modes of transport included walking (7.4%) and cycling (4.6%). These proportions remain consistent with the responses to the Town Appraisal 2000.

Barriers to employment

49 respondents indicated that they are actively seeking work currently. Barriers preventing them from taking up employment, training or study opportunities included: the cost of childcare and ill health / disability. However, in the main a host of 'other' non-specified factors were felt to be critical barriers. This reflects the often very specific nature of problems facing individuals out of work, especially when unemployment levels are very low.

Local employer perspectives

The views of local employers are based on discussions held during the course of 2005, plus the Business Survey completed by 28 firms drawn from a cross-section of sectors (manufacturing 21%, other services 18%, construction 18%, retail 14%, business services 14%, distribution 11% and tourism 4%) and locations (town centre 21%, Arden Industrial Estate 61% and Kings Coughton Industrial Estate 14%).

Profile of local businesses

For those responding to the Business Survey, the average age of the business was 19.2 years with the year of establishment ranging from 1944 to 2005. Small and medium sized firms (SMEs) predominate employing on average 17 persons each. The majority of employees (50.4%) live within 5 miles of their employer.

This further underlines the robustness of the local economy with a diverse mix of sectors and age of firms, including both new starts and long established firms. Overall there is no dominance on one major employer or sector; SMEs tend to be resilient to fluctuations in the trade cycle and changing patterns of demand.

The majority of businesses are locally orientated; on average 42% of sales arise from customers in Warwickshire, 32% of sales arise elsewhere in the UK outside of the West Midlands region and just 9% of sales are to customers elsewhere in the EU. This reflects the predominance of local retail and business services.

In terms of workforce change, over the past 12 months half of the businesses reported an increase in employees and some 60% anticipate their workforce to increasing over the following 12 months. 12 firms thought they would need to enlarge their premises over the next decade.

Twelve firms identified problems filling vacancies (mainly advertised via the local press). Key factors cited include: lack of applicants with required qualifications / skills (8 firms), lack of applicants with required experience (7 firms) and general lack of suitable candidates / basic ability (9 firms). This underlines the continuing significance of skills and training but also basic levels of educational achievement and what might be termed 'life-skills'.

The major constraints on business expansion were identified as: premises (44%), finance (24%), clients (20%) and labour supply (16%).

Major concerns

Discussions with local employers highlighted the following specific concerns:

- Inadequate parking facilities in Alcester
- Difficulties in recruiting local people / shortage of local labour
- Limited contact between the schools and local industry
- Making Alcester more attractive to visitors and tourists

parking, traffic & Jootpaths

Parking

Parking is becoming an increasing issue along with the general increase in car ownership rates combined with the general increase in development densities.

This is indicated in the questionnaire, with an average of 1.52 vehicles per household. For the 721 households that responded, 1,014 cars were kept. While 32.7% had access to a garage, a further 58% parked vehicles off the road. The highest level of on road parking was in Alcester (10%).

58% of respondents cited occasional parking problems in Alcester and 13.5% frequent problems. This is reflect in the recent study by WSP³ which found that virtually all town centre car parks were full at some point in the day along with frequently observed illegal and incorrect parking.

While the general road network was not mentioned, local businesses also have emphasised the need for additional parking facilities in Alcester.

Traffic

In view of the above it is perhaps not surprising to find that general congestion and the lack of parking were considered to be the most significant contributory factors to the traffic problems in the Alcester area. 13 respondents specifically mentioned the High Street 'crossings' as an issue.

The two issues highlighted tend to be strongly related, with High Street tending to be the first preference for parking, and then if no spaces are available drivers continue through town to other parking sites.

Speeding traffic is also considered to be a problem by a (slight) majority of respondents (55%), especially in Alcester. While over ¼ of respondents wouldn't support any suggested speed control measures, the other ¾ would support the suggested measures fairly equally. Warning signs (31%) being the most popular measure, closely followed by cameras (29%), then 'children at play' signs, new speed limits and extended speed limits.

Roads & footpaths

Around ¾ of respondents felt the state of the roads and pavements is reasonable or good. However, when asked how user-friendly the pavements are for people with disabilities, pushchairs or wheelchairs, 31% thought they were poor.

_

³ WSP Development. Alcester Market Town Initiative: Final Report. March 2003.

environment

When asked about what factors are 'most important' to local residents, the environment was rated second. This reflects the quality of the urban fabric, the rivers (Arrow, and the Alne which joins the former in Oversley Green), associated spaces and the countryside which lies within one of the five main character areas within the District known as the Arden area. Arden is a medieval term meaning high / steep.

Built environment

Alcester has a wealth of architecturally and historically important buildings: the Town Hall (circa 1620), St Nicholas Church (the focal point of the High St), Old Malthouse and Malt Mill Lane (a conservation area), Cruck House in Henley Street (the oldest surviving house in Alcester) and Churchill House (a fine example of an 18th century property). There are several historic connecting passageways in the town locally known as 'tueries'.

The built environment is further embellished by the successful 'Alcester in Bloom' initiative. The Town has won the regional and national competition. A number of trees within the Town are covered by Tree Preservation Orders. The area contains significant sites of archaeological interest, many housed in the Museum. The Alcester & District History Society has produced a Roman Trail for the town. ⁴

Countryside access

The surrounding natural environment is extremely attractive and includes the River Arrow Local Nature Reserve.

While the River Arrow tends to be hidden from the casual visitor, the surrounding countryside is in general attractive and accessible. Local footpaths are in a relatively good state having been the subject of a three year programme of work by Alcester Civic Society and Warwickshire County Council. This is reflected in the high proportion of respondents that know where local footpaths are and can use them without difficulty (77%).

Further non-motorised access is afforded via the National Cycleway routes through Great Alne and Kings Coughton.

Planning and development

60% of respondents thought it is appropriate at this stage to identify sites which might be suitable for future housing needs. Of the potentially suitable sites identified, very high proportions gave positive responses to development on the proposed sites at the former St Nicholas Infant School in Moorfield Road (80%) and the car showroom on Priory Road (75%).

⁴ Roman Alcester – Another stroll with History, Alcester & District History Society.

appendices

- A1. Alcester Town plan questionnaire Summary analysis of results
- A2. Business Survey
- A3. Action Plan

A1. Alcester Town Plan Household Survey

HOUSEHOLD SECTION

Question 1: How many people including children normally live in your household?

	Alcester (incl Alcester Heath)	Oversley Green	Kinwarton	Arrow	Coughton	ALL AREAS
No. Households	532	43	117	21	8	721
No. in households	1183	85	285	58	25	1636
Ave. persons per household	2.22	1.98	2.44	2.76	3.13	2.27

NB.. get actual no. households from census & determine response rates

Question 2: Please enter the number of people in your household in each age group:

Q2		ester (ster He	•	Over	sley G	reen	Ki	nwart	on		Arrow		C	oughto	on	AL	L ARE	AS	
No. responses		532			43			117			21			8			721		
Age Range?	М	F	All	М	F	All	М	F	All	М	F	All	М	F	All	М	F	All	
0-4	13	32	45	0	0	0	6	3	9	0	1	1	1	0	1	20	36	56	
5-10	21	36	57	0	4	4	4	12	16	0	2	2	0	2	2	25	56	81	
11-15	26	39	65	2	5	7	11	7	18	4	2	6	1	1	2	44	54	98	
16-17	21	24	45	1	1	2	4	4	8	1	1	2	1	1	2	28	31	59	
18-24	29	26	55	2	1	3	9	7	16	2	3	5	1	2	3	43	39	82	
25-44	87	132	219	2	5	7	20	29	49	1	4	5	1	1	2	111	171	282	
45-59	115	134	249	10	14	24	27	38	65	10	9	19	4	4	8	166	199	365	
60-64	60	64	124	4	5	9	23	20	43	4	3	7	1	0	1	92	92	184	
65-74	81	85	166	9	9	18	21	22	43	5	5	10	1	1	2	117	122	239	
75-84	61	69	130	5	4	9	9	8	17	1	0	1	1	1	2	77	82	159	
85+	6	22	28	1	1	2	0	1	1	0	0	0	0	0	0	7	24	31	
	520	663	1183	36	49	85	134	151	285	28	30	58	12	13	25	730	906	1636	
Ave Age.	48.4	46.1	47.1	56.4	48.4	51.8	45.8	45.5	45.6	47.9	42.1	44.9	42.2	36.8	39.4	48.2	45.8	46.9	
M:F	44%	56%		42%	58%		47%	53%		48%	52%		48%	52%		45%	55%		

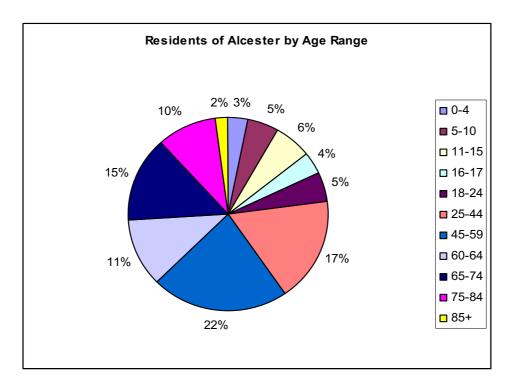
Women make up 55% of the population but have an average age 2.4 years below that of men.

Average age in Alcester is far higher than national average (?? Yrs)

Coughton has the youngest average age and highest persons per household \Rightarrow young families

Oversley Green has the highest average age and lowest persons per household → retirees

NB: Average age calculated on midpoint ages, with upper category taken as 85, which may slightly underestimate average age.



Roughly: 18% children; 38% retirees; 44% working age. How does this compare nationally? What does the population census say?

Question 3: Where does your household live?

Q3	No. Households				
Alcester (incl Alcester Heath)	532	74%			
Oversley Green	43	6%			
Kinwarton	117	16%			
Arrow	21	3%			
Coughton	8	1%			
ALL AREAS	721	100%			

Question 4: Type of Dwelling

Q4	Alcester (incl		•			arton	Arı	row	Coug	hton	ALL AREAS	
	Alceste	r Heath)										
Dwelling Type ?												
Privately rented	6	1.2%	1	2.3%	0	0.0%	2	9.5%	0	0.0%	9	1.3%
Local Authority rented	2	0.4%	0	0.0%	0	0.0%	0	0.0%	0	0.0%	2	0.3%
Housing Association rented	74	14.5%	0	0.0%	1	0.9%	0	0.0%	0	0.0%	75	10.8%
ALL RENTED	82	16.0%	1	2.3%	1	0.9%	2	9.5%	0	0.0%	86	12.4%
Owner-occupied	426	83.4%	42	97.7%	111	98.2%	19	90.5%	7	100.0%	605	87.1%
Shared ownership	3	0.6%	0	0.0%	1	0.9%	0	0.0%	0	0.0%	4	0.6%
ALL OWNED	429	84.0%	42	97.7%	112	99.1%	19	90.5%	7	100.0%	609	87.6%
Other	0	0.0%	0	0.0%	0	0.0%	0	0.0%	0	0.0%	0	0.0%
No. responses	511	100.0%	43	100.0%	113	100.0%	21	100.0%	7	100.0%	695	100.0%

Notable that outlying areas of the town are predominantly owner-occupied

Questions 5-7: Educational Attendance & Needs

Appendices - Town Plan Questionnaire Analysis

Q5 No. <16s attending?	Alcest	er (incl	Oversle	ey Green	Kinw	arton	Arı	row	Cou	ghton	ALL AREAS	
	Alceste	r Heath)										
Play Group	7	4.2%	0	0.0%	1	2.3%	0	0.0%	0	0.0%	8	3.4%
Nursery School	20	12.0%	0	0.0%	5	11.4%	1	10.0%	0	0.0%	26	11.0%
Primary School	66	39.8%	1	8.3%	17	38.6%	2	20.0%	2	50.0%	88	37.3%
Middle School	1	0.6%	0	0.0%	0	0.0%	0	0.0%	0	0.0%	1	0.4%
Secondary School	72	43.4%	8	66.7%	21	47.7%	7	70.0%	2	50.0%	110	46.6%
Special Needs School	0	0.0%	0	0.0%	0	0.0%	0	0.0%	0	0.0%	0	0.0%
Other	0	0.0%	3	25.0%	0	0.0%	0	0.0%	0	0.0%	3	1.3%
No. responses	166	100.0%	12	100.0%	44	100.0%	10	100.0%	4	100.0%	236	100.0%
Q6 No. children with special	4		0		2		1		0		7	
educational needs												
Q7 No. 16+s attending?												
Sixth Form College	21	42.0%	0	0.0%	3	20.0%	1	33.3%	2	50.0%	27	36.0%
University	20	40.0%	1	33.3%	10	66.7%	2	66.7%	2	50.0%	35	46.7%
Training Courses	9	18.0%	2	66.7%	2	13.3%	0	0.0%	0	0.0%	13	17.3%
No. responses	50	100.0%	3	100.0%	15	100.0%	3	100.0%	4	100.0%	75	100.0%

NB.. Q2 implies 235 under 16s and 141 16-24 year olds. Hence 75/141 = 53% of 16-24 year olds are in FE/HE.

Question 8: Is any individual in your household, or your whole household, currently in need of alternative accommodation?

Q8 In need of alternative	Alcest	Alcester (incl		Oversley Green		Kinwarton		ow	Coughton		ALL AREAS	
accomodation	Alceste	Icester Heath)										
Yes	41	9.7%	3	9.7%	6	5.9%	5	25.0%	0	0.0%	55	9.5%
No	382		28		95		15		6		526	
All responses	423		31		101		20		6		581	

NOTE: Arrow exceptionally high with 25% needing alternative accommodation!

Question 9: If your household/individual is unable to move to accommodation of the type needed, is this because?

Q9 Unable to move because:	Alcest	er (incl	Oversle	y Green	Kinw	arton	Arı	ow	Coug	hton	ALL AREAS		
	Alceste	Alcester Heath)											
Can't afford moving costs	19	24.7%	0	0.0%	3	25.0%	2	40.0%	0		24	24.5%	
Lack of LA/HA homes	16	20.8%	2	50.0%	3	25.0%	0	0.0%	0		21	21.4%	
Lack of suitable to buy	14	18.2%	0	0.0%	2	16.7%	2	40.0%	0		18	18.4%	
Lack of private rentals	9	11.7%	0	0.0%	0	0.0%	0	0.0%	0		9	9.2%	
Other	7	9.1%	1	25.0%	0	0.0%	0	0.0%	0		8	8.2%	
Price	5	6.5%	0	0.0%	1	8.3%	0	0.0%	0		6	6.1%	
Other financial commitments	5	6.5%	0	0.0%	1	8.3%	0	0.0%	0		6	6.1%	
No suitable sheltered housing	1	1.3%	1	25.0%	2	16.7%	1	20.0%	0		5	5.1%	
Not able to get a job	1	1.3%	0	0.0%	0	0.0%	0	0.0%	0		1	1.0%	
No. responses	77		4		12		5		0		98		
NB Households could make	NB Households could make multiple responses to this question												

Question 10: If yes to Q8, where do you as a household/individual need to move to?

Q10 Where do you need to	Alcester (incl		Oversley Green		Kinwarton		Arrow		Coughton		ALL AREAS	
move to?	Alceste	Alcester Heath)										
Elsewhere in Alcester	25	58.1%	2	66.7%	7	87.5%	2	40.0%	0		36	61.0%
Elsewhere in the district	5	11.6%	1	33.3%	1	12.5%	1	20.0%	0		8	13.6%
Outside Alcester, within 10 miles	9	20.9%	0	0.0%	0	0.0%	2	40.0%	0		11	18.6%
Over 10 miles away	4	9.3%	0	0.0%	0	0.0%	0	0.0%	0		4	6.8%
All responses	43	100.0%	3	100.0%	8	100.0%	5	100.0%	0		59	100.0%

Most want to stay in the town/district

Question 11: How many roadworthy vehicles are kept by your household?

Appendices - Town Plan Questionnaire Analysis

Q11 Roadworthy vehicles in	Alcest	er (incl	Oversle	y Green	Kinw	arton	Arrow		Coughton		ALL AREAS	
households	Alceste	Alcester Heath)										
Cars	716	91.8%	57	91.9%	180	94.2%	47	94.0%	14	87.5%	1014	92.3%
Vans	26	3.3%	2	3.2%	6	3.1%	1	2.0%	1	6.3%	36	3.3%
Motor Bikes	31	4.0%	1	1.6%	4	2.1%	1	2.0%	1	6.3%	38	3.5%
Adapted vehicles	5	0.6%	2	3.2%	1	0.5%	1	2.0%	0	0.0%	9	0.8%
Lorries	2	0.3%	0	0.0%	0	0.0%	0	0.0%	0	0.0%	2	0.2%
All Vehicles	780	100.0%	62	100.0%	191	100.0%	50	100.0%	16	100.0%	1099	100.0%
No. household responses	532		43		117		21		8		721	
Vehicles per household	1.47		1.44		1.63		2.38		2.00		1.52	

PERSONAL SECTION

Question 12: Sex of Personal Respondents

Q12 Personal Respondents	Alcester (incl		Oversley Green		Kinwarton		Arrow		Coughton		ALL A	REAS
	Alceste	Alcester Heath)								1		
Male	476	44.8%	34	42.0%	124	48.1%	25	50.0%	11	50.0%	670	45.5%
Female	587		47		134		25		11		804	
All responses	1063		81		258		50		22		1474	

Question 13: What age group do you belong to?

Q13 Age of personal	Alcest	er (incl	Oversle	y Green	Kinw	arton	Arı	ow	Coug	hton	ALL A	REAS
respondents	Alceste	r Heath)										
Age Range ?												
11-15	61	5.8%	7	8.6%	16	6.2%	6	10.9%	2	9.1%	92	6.2%
16-17	45	4.3%	2	2.5%	11	4.2%	2	3.6%	2	9.1%	62	4.2%
18-24	54	5.1%	3	3.7%	15	5.8%	5	9.1%	3	13.6%	80	5.4%
25-44	216	20.5%	6	7.4%	49	18.8%	5	9.1%	2	9.1%	278	18.9%
45-59	243	23.0%	25	30.9%	65	25.0%	19	34.5%	8	36.4%	360	24.4%
60-64	123	11.7%	9	11.1%	43	16.5%	7	12.7%	1	4.5%	183	12.4%
65-74	167	15.8%	20	24.7%	43	16.5%	10	18.2%	2	9.1%	242	16.4%
75-84	118	11.2%	7	8.6%	17	6.5%	1	1.8%	2	9.1%	145	9.8%
85+	28	2.7%	2	2.5%	1	0.4%	0	0.0%	0	0.0%	31	2.1%
	1055	100.0%	81	100.0%	260	100.0%	55	100.0%	22	100.0%	1473	100.0%
Ave Age.	50.9		53.9		49.5		47.0		44.0		50.6	

NB: Average age calculated on midpoint ages, with upper category taken as 85, which may slightly underestimate average age.

Question 14: How long have you lived in the Alcester area?

Q14 How long have you lived in the	l	er (incl r Heath)	Oversley Green		Kinwarton		Arrow		Coughton		ALL A	AREAS
Alcester area?												
Less than a year	22	4.2%	1	2.1%	2	1.7%	0	0.0%	0	0.0%	25	3.5%
One to Five years	66	12.6%	6	12.8%	7	5.9%	3	13.6%	3	33.3%	85	11.8%
Six to Fifteen years	100	19.2%	10	21.3%	20	16.9%	5	22.7%	2	22.2%	137	19.1%
Sixteen to Twentyfive yrs	85	16.3%	12	25.5%	26	22.0%	5	22.7%	0	0.0%	128	17.8%
Twentysix to Fifty years	152	29.1%	13	27.7%	50	42.4%	9	40.9%	2	22.2%	226	31.5%
Fiftyone plus years	22	4.2%	1	2.1%	6	5.1%	0	0.0%	0	0.0%	29	4.0%
Whole Life	75	14.4%	4	8.5%	7	5.9%	0	0.0%	2	22.2%	88	12.3%
	522	100.0%	47	100.0%	118	100.0%	22	100.0%	9	100.0%	718	100.0%
Average years:	22.1		21.3		26.8		23.0		15.1		22.9	

NB: Average time calculated on midpoint years for categories excluding 'whole life'. 51+ category taken as 51, which may slightly underestimate years.

Question 15: Employment status

Q15 Employment status	Alcest	,		ey Green	Kinw	arton	Arı	row	Coug	hton	ALL A	REAS
	Alceste	r Heath)										
An employee	216	39.4%	14	29.8%	57	46.3%	7	33.3%	2	22.2%	296	39.6%
Unemployed	5	0.9%	1	2.1%	3	2.4%	0	0.0%	0	0.0%	9	1.2%
Self-employed - employs others	18	3.3%	0	0.0%	3	2.4%	1	4.8%	3	33.3%	25	3.3%
Self-employed - no others	34	6.2%	4	8.5%	6	4.9%	1	4.8%	0	0.0%	45	6.0%
Govt training scheme	0	0.0%	0	0.0%	0	0.0%	0	0.0%	0	0.0%	0	0.0%
Full time education	6	1.1%	0	0.0%	0	0.0%	0	0.0%	0	0.0%	6	0.8%
Unwaged house wife/husband	17	3.1%	4	8.5%	1	0.8%	1	4.8%	1	11.1%	24	3.2%
Retired	239	43.6%	22	46.8%	52	42.3%	11	52.4%	3	33.3%	327	43.7%
Permanently sick/disabled	11	2.0%	2	4.3%	1	0.8%	0	0.0%	0	0.0%	14	1.9%
Other	2	0.4%	0	0.0%	0	0.0%	0	0.0%	0	0.0%	2	0.3%
No. responses	548	100.0%	47	100.0%	123	100.0%	21	100.0%	9	100.0%	748	100.0%

Cross tabs by age and sex may be interesting for this Q

Question 16: Where is your main place of work?

Q16 - Place of Work		er (incl r Heath)		ey Green	Kinw	arton	Arı	row	Coug	jhton	ALL A	AREAS
At home	25	9.1%	5	26.3%	3	4.5%	0	0.0%	3	50.0%	36	9.6%
Alcester area	89	32.4%	5	5 26.3%		32.8%	1	11.1%	3	50.0%	120	31.9%
Elsewhere in the county	75	27.3%	4	21.1%	21	31.3%	4	44.4%	0	0.0%	104	27.7%
W Mids conurbation	65	23.6%	4	21.1%	16	23.9%	3	33.3%	0	0.0%	88	23.4%
Mobile job	21	7.6%	1	5.3%	5	7.5%	1	11.1%	0	0.0%	28	7.4%
	275	100.0%	19	100.0%	67	100.0%	9	100.0%	6	100.0%	376	100.0%

Question 17: If you are actively seeking work, are there any barriers that are preventing you from taking up employment, training or study opportunities?

Q17 Barriers to	Alcest	er (incl	Oversle	Oversley Green		arton	Arr	ow	Coug	hton	ALL A	REAS
employment etc	Alceste	r Heath)										
Care for dep. Adult	2	4.1%	0	0.0%	0	0.0%	0		0		2	3.2%
Availability of child care	4	8.2%	0	0.0%	0	0.0%	0		0		4	6.5%
Cost of child care	6	12.2%	0	0.0%	1	11.1%	0		0		7	11.3%
Transport access	4	8.2%	1	25.0%	1	11.1%	0		0		6	9.7%
Experience	1	2.0%	0	0.0%	0	0.0%	0		0		1	1.6%
Qualifications	0	0.0%	0	0.0%	0	0.0%	0		0		0	0.0%
Disability/ ill health	4	8.2%	2	50.0%	1	11.1%	0		0		7	11.3%
Lack of info/ advice	1	2.0%	1	25.0%	0	0.0%	0		0		2	3.2%
None of the above	27	55.1%	0	0.0%	6	66.7%	0		0		33	53.2%
No. responses	49	100.0%	4	100.0%	9	100.0%	0		0		62	100.0%

Question 18: What is, or would be, your main means of transport to work, training or study?

Q18 Transport to	Alcest	er (incl	Oversle	y Green	Kinv	varton	Ar	row	Cou	ghton	ALL A	REAS
Work	Alceste	r Heath)										
Car/Van	264	78.6%	18	72.0%	64	82.1%	11	91.7%	7	77.8%	364	79.1%
Bus	10	3.0%	1	4.0%	5	6.4%	1	8.3%	0	0.0%	17	3.7%
Private Bus	0	0.0%	0	0.0%	0	0.0%	0	0.0%	0	0.0%	0	0.0%
Taxi	0	0.0%	0	0.0%	0	0.0%	0	0.0%	0	0.0%	0	0.0%
Bicucle	16	4.8%	3	12.0%	2	2.6%	0	0.0%	0	0.0%	21	4.6%
Motorbike/Moped etc	1	0.3%	0	0.0%	1	1.3%	0	0.0%	0	0.0%	2	0.4%
Train	0	0.0%	0	0.0%	0	0.0%	0	0.0%	0	0.0%	0	0.0%
Walk	30	8.9%	1	4.0%	3	3.8%	0	0.0%	0	0.0%	34	7.4%
Other	0	0.0%	0	0.0%	0	0.0%	0	0.0%	0	0.0%	0	0.0%
Not applicable	15	4.5%	2	8.0%	3	3.8%	0	0.0%	2	22.2%	22	4.8%
No. responses	336	100.0%	25	100.0%	78	100.0%	12	100.0%	9	100.0%	460	100.0%

Question 19: If responsible for a vehicle, where do you usually park it?

Q19 Parking	Alcester (incl		Oversle	y Green	Kinw	arton	Arı	ow	Coug	hton	ALL A	REAS
	Alceste	r Heath)										
Garage at home	135	29.1%	18	42.9%	43	39.1%	13	56.5%	3	33.3%	212	32.7%
Garage elsewhere	13	2.8%	0	0.0%	0	0.0%	0	0.0%	0	0.0%	13	2.0%
Off road	270	58.2%	24	57.1%	66	60.0%	10	43.5%	6	66.7%	376	58.0%
On road	46	9.9%	0	0.0%	1	0.9%	0	0.0%	0	0.0%	47	7.3%
Not applicable	0	0.0%	0	0.0%	0	0.0%	0	0.0%	0	0.0%	0	0.0%
No. responses	464	100.0%	42	100.0%	110	100.0%	23	100.0%	9	100.0%	648	100.0%

Question 20 : If you have a vehicle, do you have problems parking in Alcester ?

Q20 Parking	Alcester (incl		Oversle	ey Green	Kinw	arton	Arı	row	Coug	ghton	ALL A	AREAS
Problems	Alcester Heath)											
Often	67	15.2%	3	3 7.3%		6.5%	3	16.7%	3	33.3%	83	13.5%
Occasional	245	55.7%	26	63.4%	74	69.2%	10	55.6%	4	44.4%	359	58.4%
Never	128	29.1%	12	29.3%	26	24.3%	5	27.8%	2	22.2%	173	28.1%
No. responses	440	100.0%	41	100.0%	107	100.0%	18	100.0%	9	100.0%	615	100.0%

Question 21 : If you use the bus, what do you use it for and how often?

Q21 Bus Use	Alcester (Incl Alcester Heath)											
175								_				
respondents		Often	+	ocas.	_	Never	 	or Occas.				
School	2	22%	1	11%	6	67%	3	33%				
Work	2	12%	10	59%	5	29%	12	71%				
Shopping	16	12%	111	85%	4	3%	127	97%				
Medical	3	16%	10	53%	6	32%	13	68%				
Social/ leisure	19	22%	65	74%	4	5%	84	95%				
Other	1	7%	10	67%	4	27%	11	73%				
				Ove	ersley							
15 respondents		Often	С	ccas.		Never	Often	or Occas.				
School	0	0%	0	0%	3	100%	0	0%				
Work	0	0%	0	0%	3	100%	0	0%				
Shopping	1	11%	6	67%	2	22%	7	78%				
Medical	0	0%	1 33%		2	67%	1	33%				
Social/ leisure	0	0%	8 80%		2	20%	8	80%				
Other	0	0%	1	33%	2	67%	1	33%				
					varton							
41 respondents		Often	С	ccas.	T	Never	Often	or Occas.				
School	0		0		0		0					
Work	3	43%	4	57%	0	0%	7	100%				
Shopping	5	17%	25	83%	0	0%	30	100%				
Medical	0	0%	3	75%	1	25%	3	75%				
Social/ leisure	0	0%	14	100%	0	0%	14	100%				
Other	1	20%	4	80%	0	0%	5	100%				
					row		_					
3 respondents		Often	С	ocas.	1	Never	Often	or Occas.				
School	0	3	0		0		0					
Work	1	100%	0	0%	0	0%	1	100%				
Shopping	0	0%	2	100%	0	0%	2	100%				
Medical	0	0%	1	100%	0	0%	1	100%				
Social/ leisure	0	0%	1	100%	0	0%	1	100%				
Other	0	0 /0	0	10070	0	0 70	0	100 /0				
Culci	J			Cou	ghton							
				Cou	Suron							

0.11					Τ				
School	0		0		0		0		
Work	0		0		0		0		
Shopping	0	0%	0	0%	1	100%	0	0%	
Medical	0	0%	0	0%	1	100%	0	0%	
Social/ leisure	0	0%	2	67%	1	33%	2	67%	
Other	0		0		0		0		
	ALL AREAS								
237									
respondents		Often	C	ccas.		Never	Often	or Occas.	
School	2	17%	1	8%	9	75%	3	25%	
\									
Work	6	21%	14	50%	8	29%	20	71%	
Shopping	6 22	21% 13%	14 144	50% 83%	8 7	29% 4%	20 166	71% 96%	
					_				
Shopping	22	13%	144	83%	7	4%	166	96%	

Difficult to interpret these results as although 237 respondents answered some of the question, only 12, 28, 173, 28, 116 and 23 answered each of the sub-questions.

Other: 3 respondents mentioned wheelchair accessibility

Question 22 : Do you think speeding traffic is a problem in the Alcester area?

Q22 Speeding a	Alcester (incl		Oversle	y Green	Kinv	arton	Arı	row	Coug	hton	ALL A	REAS
problem?	Alceste	Alcester Heath)										
Yes	291	57.7%	19	19 44.2%		44.0%	16	76.2%	4	44.4%	378	55.1%
No	195	38.7%	24	55.8%	57	52.3%	5	23.8%	5	55.6%	286	41.7%
No opinion	18	3.6%	0	0.0%	4	3.7%	0	0.0%	0	0.0%	22	3.2%
No. responses	504	100.0%	43	100.0%	109	100.0%	21	100.0%	9	100.0%	686	100.0%

Question 23: Would you support the following speed control measures in the Alcester area?

Q23 Speed Control	Alcest	Alcester (incl		y Green	Kinw	arton	Arr	ow	Coug	hton	ALL A	REAS
Cameras	158	31.9%	9	22.0%	21	20.2%	6	28.6%	2	25.0%	196	29.3%
Speed Limit Extn	73	14.7%	5	12.2%	17	16.3%	7	33.3%	2	25.0%	104	15.5%
New Speed Limits	118	23.8%	11	26.8%	21	20.2%	8	38.1%	3	37.5%	161	24.1%
Child at Play signs	126	25.5%	2	4.9%	31	29.8%	6	28.6%	2	25.0%	167	25.0%
Warning signs	145	29.3%	13	31.7%	37	35.6%	8	38.1%	3	37.5%	206	30.8%
None of above	120	24.2%	13	31.7%	35	33.7%	4	19.0%	3	37.5%	175	26.2%
No. responses	740		53		162		39		15		1009	
No. persons	495		41		104		21		8		669	

Over ¼ of respondents wouldn't support any of the suggested measures. The other ¾ would support the suggested measures fairly equally, with warning signs being the most popular measure, closely followed by cameras, then 'children at play' signs, new speed limits and extended speed limits.

3 respondents noted that they would support LESS road warning signs!

Question 24 : Is there need for more accommodation of the following types in the Alcester area ?

Q24 Accomodation	Alcest	er (incl	Oversle	y Green	Kinw	arton	Arı	ow	Coug	jhton	ALL A	REAS
Needs	Alceste	r Heath)										
Private Rented	51	11.2%	1	3.4%	7	7.4%	2	11.8%	0	0.0%	61	10.1%
LA/HA Rented	130	28.6%	6	20.7%	20	21.1%	4	23.5%	0	0.0%	160	26.6%
Owner-occupied	50	11.0%	1	3.4%	13	13.7%	7	41.2%	1	16.7%	72	12.0%
Shared ownership	63	13.9%	0	0.0%	11	11.6%	0	0.0%	0	0.0%	74	12.3%
Sheltered housing	53	11.7%	6	20.7%	11	11.6%	2	11.8%	0	0.0%	72	12.0%
Adapted Housing	23	5.1%	0	0.0%	4	4.2%	0	0.0%	0	0.0%	27	4.5%
Restricted sale to locals	133	29.3%	5	17.2%	22	23.2%	4	23.5%	2	33.3%	166	27.6%
Low cost sale	160	35.2%	5	17.2%	27	28.4%	6	35.3%	2	33.3%	200	33.3%
Other	3	0.7%	2	6.9%	1	1.1%	1	5.9%	0	0.0%	7	1.2%
No need for any	113	24.9%	9	31.0%	28	29.5%	4	23.5%	2	33.3%	156	26.0%
No. responses	779		35		144		30		7		995	
No. persons	454		29		95		17		6		601	

26% of the respondents felt there was no need for additional accommodation in any of these categories.

The remaining 74% of respondents felt most strongly about the need for low cost sale accommodation (33% felt more was needed), restricted sales to locals (28%), LA/HA rentals (26%). 10-12% felt there was a need for more private rentals, owner occupied, shared ownership and sheletered housing, whilst 5% felt there was a need fro more adapted accommodation and 1% felt there were other accommodation needs.

Other:

4 respondents felt there was a shortage of starter homes & 1 respondent felt there should be more single person homes

Is there any value in analysing these results by age group?

Question 25 : What type(s) of housing development would be acceptable in the Alcester area to you?

Q25 Acceptable Development	Alcest	`		y Green	Kinw	arton	Arı	row	Coug	hton	ALL A	REAS
	Alceste	Alcester Heath)										
None	120	24.3%	6	15.4%	22	19.8%	3	14.3%	0	0.0%	151	22.6%
Single dwellings in controlled locations	90	18.3%	11	28.2%	24	21.6%	3	14.3%	0	0.0%	128	19.1%
Small groups of less than 10	167	33.9%	14	35.9%	49	44.1%	9	42.9%	2	40.0%	241	36.0%
Carefully designed larger groups	43	8.7%	5	12.8%	13	11.7%	3	14.3%	0	0.0%	64	9.6%
Conversion of redundant buildings	260	52.7%	28	71.8%	59	53.2%	14	66.7%	4	80.0%	365	54.6%
Expansion on the edge of Alcester	74	15.0%	1	2.6%	11	9.9%	3	14.3%	0	0.0%	89	13.3%
Other (specify)	12	2.4%	3	7.7%	1	0.9%	3	14.3%	0	0.0%	19	2.8%
No. responses	766		68		179		38		6		1057	
No. persons	493		39		111		21		5		669	

23% off respondents think there should be no housing development in the Alcester area.

55% believe redundant buildings should be converted to housing.

36% believe small groups of less than 10 homes are acceptable.

19% believe single homes in controlled locations are acceptable.

13% believe expansion at the edge of the town is OK.

Only 10% believe groups of houses larger than 10 are acceptable and only 3% specified other acceptable development:

Other: 1 respondent mentioned developing Allimore Lane and 2 mentioned building one bedroom apartments.

Question 26 : In your view would it be appropriate at this stage to identify sites which might possibly be suitable for future housing needs?

Q26 Identify sites	Alcest	Alcester (incl		y Green	Kinv	arton	Ar	row	Coug	ghton	ALL A	AREAS
for housing?	Alceste	r Heath)										
Yes	285	59.0%	26	60.5%	67	60.9%	14	73.7%	6	75.0%	398	60.0%
No	198	41.0%	17	39.5%	43	39.1%	5	26.3%	2	25.0%	265	40.0%
No. responses	483	100.0%	43	100.0%	110	100.0%	19	100.0%	8	100.0%	663	100.0%

Question 27 : If yes, do you think any of the following are potentially suitable or not?

Q27 suitable sites	Alcester (Incl Alcester Heath)							
299 respondents	Y	es	N	lo	Not	Sure	All Res	ponses
Kinwarton Farm House	104	61%	32	19%	34	20%	170	100%
Allimore Lane	92	54%	53	31%	24	14%	169	100%
St Nicholas Old Nursery	187	79%	36	15%	15	6%	238	100%
Savilles Site	158	75%	31	15%	22	10%	211	100%
Other	13	93%	1	7%	0	0%	14	100%
				Ove	rsley		•	
27 respondents	Y	es	N	lo	Not	Sure	All Res	ponses
Kinwarton Farm House	6	46%	2	15%	5	38%	13	100%
Allimore Lane	7	47%	5	33%	3	20%	15	100%
St Nicholas Old Nursery	10	56%	2	11%	6	33%	18	100%
Savilles Site	10	59%	3	18%	4	24%	17	100%
Other	3	100%	0	0%	0	0%	3	100%
				Kinw	arton			
68 respondents	Y	es	N	lo	Not	Sure	All Res	ponses
Kinwarton Farm House	16	48%	15	45%	2	6%	33	100%
Allimore Lane	20	54%	10	27%	7	19%	37	100%
St Nicholas Old Nursery	44	88%	5	10%	1	2%	50	100%
Savilles Site	47	84%	4	7%	5	9%	56	100%
Other	5	100%	0	0%	0	0%	5	100%
				Arr	ow			
13 respondents	Υ	es	1	lo	Not	Sure	All Res	ponses
Kinwarton Farm House	4	80%	0	0%	1	20%	5	100%
INITIWALIUH LAHIH LIUUSE					•			,
Allimore Lane	4	57%	2	29%	1	14%	7	100%
Allimore Lane St Nicholas Old Nursery	4	57% 92%	2	29% 0%	1	8%	12	
Allimore Lane	4 11 5	57%	2 0 1	29%	1 1 3		12 9	100%
Allimore Lane St Nicholas Old Nursery	4	57% 92%	2	29% 0% 11%	1 1 3 0	8%	12	100% 100%
Allimore Lane St Nicholas Old Nursery Savilles Site	4 11 5	57% 92%	2 0 1	29% 0% 11%	1 1 3	8%	12 9	100% 100%
Allimore Lane St Nicholas Old Nursery Savilles Site Other 5 respondents	4 11 5 0	57% 92% 56% es	2 0 1 0	29% 0% 11% Couç	1 1 3 0 ghton	8% 33% Sure	12 9 0	100% 100% 100%
Allimore Lane St Nicholas Old Nursery Savilles Site Other 5 respondents Kinwarton Farm House	4 11 5 0 Y	57% 92% 56%	2 0 1 0	29% 0% 11% Couç	1 1 3 0	8% 33%	12 9 0	100% 100% 100%
Allimore Lane St Nicholas Old Nursery Savilles Site Other 5 respondents Kinwarton Farm House Allimore Lane	4 11 5 0 Y 2	57% 92% 56% es	2 0 1 0 	29% 0% 11% Coug lo	1 1 3 0 ghton Not 0	8% 33% Sure 0%	12 9 0 All Res 2 0	100% 100% 100% ponses 100%
Allimore Lane St Nicholas Old Nursery Savilles Site Other 5 respondents Kinwarton Farm House Allimore Lane St Nicholas Old Nursery	4 11 5 0 Y 2 0 4	57% 92% 56% es 100%	2 0 1 0 ••••••••••••••••••••••••••••••••	29% 0% 11% Coug lo 0%	1 1 3 0 9hton Not 0 0	8% 33% Sure 0%	12 9 0 All Res 2 0 4	100% 100% 100% ponses 100%
Allimore Lane St Nicholas Old Nursery Savilles Site Other 5 respondents Kinwarton Farm House Allimore Lane	4 11 5 0 Y 2 0 4 2	57% 92% 56% es	2 0 1 0 ••••••••••••••••••••••••••••••••	29% 0% 11% Coug lo	1 1 3 0 9hton Not 0 0	8% 33% Sure 0%	12 9 0 All Res 2 0	100% 100% 100% ponses 100%
Allimore Lane St Nicholas Old Nursery Savilles Site Other 5 respondents Kinwarton Farm House Allimore Lane St Nicholas Old Nursery	4 11 5 0 Y 2 0 4	57% 92% 56% es 100%	2 0 1 0 ••••••••••••••••••••••••••••••••	29% 0% 11% Coug lo 0% 0%	1 1 3 0 9hton Not 0 0 0	8% 33% Sure 0%	12 9 0 All Res 2 0 4	100% 100% 100% ponses 100%
Allimore Lane St Nicholas Old Nursery Savilles Site Other 5 respondents Kinwarton Farm House Allimore Lane St Nicholas Old Nursery Savilles Site Other	4 11 5 0 Y 2 0 4 2	57% 92% 56% 100% 100% 100%	2 0 1 0 0 0 0 0 0 0	29% 0% 11% Coug lo 0% 0% 0% ALL A	1 1 3 0 yhton Not 0 0 0 0	8% 33% Sure 0% 0%	12 9 0 All Res 2 0 4 2	100% 100% 100% ponses 100% 100%
Allimore Lane St Nicholas Old Nursery Savilles Site Other 5 respondents Kinwarton Farm House Allimore Lane St Nicholas Old Nursery Savilles Site Other 412 respondents	4 11 5 0 VY 2 0 4 2 0 VY	57% 92% 56% es 100% 100%	2 0 1 0 0 0 0 0 0 0	29% 0% 11% Coug lo 0% 0% 0% ALL A	1 1 3 0 yhton Not 0 0 0 0 0	8% 33% Sure 0% 0% 0%	12 9 0 All Res 2 0 4 2 0	100% 100% 100% ponses 100% 100%
Allimore Lane St Nicholas Old Nursery Savilles Site Other 5 respondents Kinwarton Farm House Allimore Lane St Nicholas Old Nursery Savilles Site Other 412 respondents Kinwarton Farm House	4 11 5 0 Y 2 0 4 2 0	57% 92% 56% 100% 100% 100% es 59%	2 0 1 0 0 0 0 0 0 0	29% 0% 11% Coug lo 0% 0% 0% ALL A	1 1 3 0 yhton Not 0 0 0 0 0 0 0 uREAS	8% 33% Sure 0% 0% 0% 5ure 19%	12 9 0 All Res 2 0 4 2 0	100% 100% 100% ponses 100% 100% ponses 100%
Allimore Lane St Nicholas Old Nursery Savilles Site Other 5 respondents Kinwarton Farm House Allimore Lane St Nicholas Old Nursery Savilles Site Other 412 respondents Kinwarton Farm House Allimore Lane	4 11 5 0 VY 2 0 4 2 0 VY 132 123	57% 92% 56% es 100% 100% 100% 59% 54%	2 0 1 0 0 0 0 0 0 0 0 0	29% 0% 11% Coug lo 0% 0% 0% ALL A lo 22% 31%	1 1 3 0 yhton Not 0 0 0 0 0 0 0 REAS Not 42	8% 33% Sure 0% 0% 0% 5ure 19% 15%	12 9 0 All Res 2 0 4 2 0 All Res 223 223	100% 100% 100% 100% ponses 100% 100% ponses 100% 100%
Allimore Lane St Nicholas Old Nursery Savilles Site Other 5 respondents Kinwarton Farm House Allimore Lane St Nicholas Old Nursery Savilles Site Other 412 respondents Kinwarton Farm House Allimore Lane St Nicholas Old Nursery	4 11 5 0 VY 2 0 4 2 0 VY 132 123 256	es 59% 54% 80%	2 0 1 0 0 0 0 0 0 0 0 0 0 0 0 0 0	29% 0% 11% Coug lo 0% 0% 0% ALL A lo 22% 31% 13%	1 1 3 0 yhton Not 0 0 0 0 0 0 REAS Not 42 35 23	8% 33% Sure 0% 0% 0% Sure 19% 15% 7%	12 9 0 All Res 2 0 4 2 0 All Res 223 228 322	100% 100% 100% 100% ponses 100% 100% 100%
Allimore Lane St Nicholas Old Nursery Savilles Site Other 5 respondents Kinwarton Farm House Allimore Lane St Nicholas Old Nursery Savilles Site Other 412 respondents Kinwarton Farm House Allimore Lane	4 11 5 0 VY 2 0 4 2 0 VY 132 123	57% 92% 56% es 100% 100% 100% 59% 54%	2 0 1 0 0 0 0 0 0 0 0 0	29% 0% 11% Coug lo 0% 0% 0% ALL A lo 22% 31%	1 1 3 0 yhton Not 0 0 0 0 0 0 0 REAS Not 42	8% 33% Sure 0% 0% 0% 5ure 19% 15%	12 9 0 All Res 2 0 4 2 0 All Res 223 223	100% 100% 100% 100% ponses 100% 100% ponses 100% 100%

Other sites:

Ctrior citos.		
Site	No. respondents	
Bridge End	6	
Old Fire Station	5	
Brooklyn site	3	
Top of Eclipse Rd	3	
Cold Comfort Lane	2	
Western edge	1	
White Lion site	1	
Rear of Greig Hall	1	
Birmingham Rd	1	

Question 28 : How user-friendly are the pavements in your area to people with disabilities, pushchairs or wheelchairs?

Q28 Pavements	Alcester (incl		Oversle	y Green	Kinw	Kinwarton A		row	Coughton		ALL AREAS	
	Alcester Heath)				_							
Good	86	17.1%	6	13.6%	20	17.9%	5	26.3%	2	25.0%	119	17.4%
Reasonable	237	47.2%	19	43.2%	52	46.4%	11	57.9%	4	50.0%	323	47.2%
Poor	161	32.1%	19	43.2%	30	26.8%	2	10.5%	2	25.0%	214	31.2%
No opinion	18	3.6%	0	0.0%	10	8.9%	1	5.3%	0	0.0%	29	4.2%
No. responses	502	100.0%	44	100.0%	112	100.0%	19	100.0%	8	100.0%	685	100.0%

Question 29 : Do you have a health problem/disability which affects your day-to-day living?

Q29 Health/disability	Alcester (incl		Oversle	y Green	Kinwarton		Arrow		Coughton		ALL AREAS	
Yes	88	17.2%	7	16.7%	18	16.2%	2	9.5%	1	11.1%	116	16.7%
No	424	82.8%	35	83.3%	93	83.8%	19	90.5%	8	88.9%	579	83.3%
No. responses	512	100.0%	42	100.0%	111	100.0%	21	100.0%	9	100.0%	695	100.0%

Question 30 : Do you have any difficulty in getting to the following?

Q30 Difficulty			Alssa	.4 () (.	۱۱۰ - ۱۱۰ - ۱۱۰ - ۱۱۰ - ۱۱۰ - ۱۱۰ - ۱۱۰ - ۱۱۰ - ۱۱۰ - ۱۱۰ - ۱۱۰ - ۱۱۰ - ۱۱۰ - ۱۱۰ - ۱۱۰ - ۱۱۰ - ۱۱۰ - ۱۱۰ - ۱				
Accessing Services 263 respondents		Often	1	ster (inci <i>i</i> sionally	Aices	ter Heath) Never	AILD	esponses		
•	35	30%	1		20	ı				
Hospital	-		60	52%	20	17%	115	100%		
Doctor	73	38%	102	53%	16	8%	191	100%		
Chemist	8	12%	20	29%	41	59%	69	100%		
Chiropodist	12	24%	19	38%	19	38%	50	100%		
Optician	11	18%	10	17%	39	65%	60	100%		
Dentist	55	46%	36	30%	28	24%	119	100%		
Other medical facility	9	35%	9	35%	8	31%	26	100%		
		Oversley								
31 respondents	(Often Occasionally Never All R						esponses		
Hospital	5	26%	10	53%	4	21%	19	100%		
Doctor	4	17%	12	50%	8	33%	24	100%		
Chemist	2	17%	3	25%	7	58%	12	100%		
Chiropodist	1	9%	3	27%	7	64%	11	100%		
Optician	3	25%	2	17%	7	58%	12	100%		
Dentist	5	33%	3	20%	7	47%	15	100%		
Other medical facility	2	29%	2	29%	3	43%	7	100%		
				Kinw	arton					
67 respondents	(Often	Occas	sionally		Never	All Re	esponses		
Hospital	7	22%	22	69%	3	9%	32	100%		
Doctor	14	33%	26	60%	3	7%	43	100%		
Chemist	0	0%	7	54%	6	46%	13	100%		
Chiropodist	6	67%	1	11%	2	22%	9	100%		
Optician	1	11%	0	0%	8	89%	9	100%		
Dentist	16	50%	12	38%	4	13%	32	100%		
Other medical facility	2	25%	5	63%	1	13%	8	100%		

				Arı	row				
12 respondents	(Often	Occas	sionally		Never	All R	esponses	
Hospital	3	60%	2	40%	0	0%	5	100%	
Doctor	5	56%	3	33%	1	11%	9	100%	
Chemist	0	0%	0	0%	1	100%	1	100%	
Chiropodist	0	0%	0	0%	1	100%	1	100%	
Optician	0	0%	0	0%	1	100%	1	100%	
Dentist	2	50%	1	25%	1	25%	4	100%	
Other medical facility	0		0		0		0		
		Coughton							
6 respondents		Often	Occas	sionally		Never	All R	esponses	
Hospital	1	50%	1	50%	0	0%	2	100%	
Doctor	4	80%	1	20%	0	0%	5	100%	
Chemist	1	50%	1	50%	0	0%	2	100%	
Chiropodist	0		0		0		0		
Optician	1	100%	0	0%	0	0%	1	100%	
Dentist	2	67%	1	33%	0	0%	3	100%	
Other medical facility	0		0		0		0		
				ALL A	REAS	S			
379 respondents		Often	Occas	sionally		Never	All R	esponses	
Hospital	51	29%	95	55%	27	16%	173	100%	
Doctor	100	37%	144	53%	28	10%	272	100%	
Chemist	11	11%	31	32%	55	57%	97	100%	
Chiropodist	19	27%	23	32%	29	41%	71	100%	
Optician	16	19%	12	14%	55	66%	83	100%	
Dentist	80	46%	53	31%	40	23%	173	100%	
Other medical facility	13	32%	16	39%	12	29%	41	100%	

Biggest access issues:

Doctors – 90% have problems accessing often or occasionally Hospitals – 84% have problems accessing often or occasionally Dentists – 77% have problems accessing often or occasionally 6 respondents noted that there is no NHS dentist in Alcester.

Question 31: If you have used any of the following services which cover the Alcester area during the last year, how do you rate the service?

Q31 Quality of Health Services		Alcester (Incl Alcester Heath)												
										All				
464 respondents	G	Good	Reasona		Poor		No	Opinion	Responses					
Doctor	262	58%	143	32%	47	10%	0	0%	452	100%				
District Nurse	65	69%	20	21%	4	4%	5	5%	94	100%				
Health Visitor	24	52%	14	30%	3	7%	5	11%	46	100%				
Home Help	10	29%	8	24%	7	21%	9	26%	34	100%				
Ambulance	65	73%	14	16%	3	3%	7	8%	89	100%				
Maternity care	10	33%	11	37%	2	7%	7	23%	30	100%				
Chiropody	32	54%	10	17%	11	19%	6	10%	59	100%				
Equipment loan	26	57%	8	17%	5	11%	7	15%	46	100%				
Meals on Wheels	6	35%	2	12%	1	6%	8	47%	17	100%				
Counselling	6	18%	6	18%	12	36%	9	27%	33	100%				
Physiotherapy	31	39%	15	19%	27	34%	6	8%	79	100%				

	Oversley Green											
									1	All		
39 respondents		Good		sonable	F	oor	No	Opinion		ponses		
Doctor	23	61%	14	37%	1	3%	0	0%	38	100%		
District Nurse	5	45%	3	27%	0	0%	3	27%	11	100%		
Health Visitor	2	33%	1	17%	0	0%	3	50%	6	100%		
Home Help	1	20%	1	20%	0	0%	3	60%	5	100%		
Ambulance	8	73%	0	0%	0	0%	3	27%	11	100%		
Maternity care	0	0%	0	0%	0	0%	3	100%	3	100%		
Chiropody	5	50%	2	20%	0	0%	3	30%	10	100%		
Equipment loan	1	25%	0	0%	0	0%	3	75%	4	100%		
Meals on Wheels	0	0%	0	0%	0	0%	3	100%	3	100%		
Counselling	0	0%	0	0%	1	25%	3	75%	4	100%		
Physiotherapy	1	11%	2 22%		3	33%	3	33%	9	100%		
					Kinw	/arton						
	_		_		_	_	١		1	All		
107 respondents		ood			No Opinion			ponses				
Doctor	72	69%	26	25%	7	7%	0	0%	105	100%		
District Nurse	19	79%	5	21%	0	0%	0	0%	24	100%		
Health Visitor	3	43%	3	43%	1	14%	0	0%	7	100%		
Home Help	2	100%	0	0%	0	0%	0	0%	2	100%		
Ambulance	15	83%	2	11%	1	6%	0	0%	18	100%		
Maternity care	2	67%	1	33%	0	0%	0	0%	3	100%		
Chiropody	8	62%	3	23%	2	15%	0	0%	13	100%		
Equipment loan	4	80%	1	20%	0	0%	0	0%	5	100%		
Meals on Wheels	2	100%	0	0%	0	0%	0	0%	2	100%		
Counselling	2	40%	2	40%	1	20%	0	0%	5	100%		
Physiotherapy	10	56%	6	33%	2	11%	0	0%	18	100%		
			Г		Ar	row	ı					
21 respondents	6	Good	Pos	sonable		oor	No	Opinion	1	All ponses		
Doctor	10	48%	9	43%	2	10%	0	0%	21	100%		
District Nurse	0	0%	2	100%	0	0%	0	0%	2	100%		
Health Visitor	0	0 70	0	10070	0	0 70	0	0 70	0	10070		
Home Help	0		0		0		0		0			
Ambulance	4	80%	1	20%	0	0%	0	0%	5	100%		
Maternity care	1	100%	0	0%	0	0%	0	0%	1	100%		
Chiropody	1	100%	0	0%	0	0%	0	0%	1	100%		
Equipment loan	0	100%	0	0 70	0	0 70	0	U 7/0	0	100%		
Meals on Wheels	0		0		0		0		0			
Counselling	0		0		0		0					
_		1000/		00/		00/	t	00/	0	1000/		
Physiotherapy	2	100%	0	0%	0	0%	0	0%	2	100%		

		Coughton											
										All			
8 respondents	G	ood	Reas	sonable	F	oor	No	Opinion	Res	ponses			
Doctor	4	57%	1	14%	2	29%	0	0%	7	100%			
District Nurse	2	67%	1	33%	0	0%	0	0%	3	100%			
Health Visitor	1	50%	0	0%	0	0%	1	50%	2	100%			
Home Help	0	0%	0	0%	0	0%	1	100%	1	100%			
Ambulance	3	75%	0	0%	0	0%	1	25%	4	100%			
Maternity care	0	0%	1	50%	0	0%	1	50%	2	100%			
Chiropody	0	0%	0	0%	0	0%	1	100%	1	100%			
Equipment loan	0	0%	0	0%	0	0%	1	100%	1	100%			
Meals on Wheels	0	0%	0	0%	0	0%	1	100%	1	100%			
Counselling	0	0%	0	0%	0	0%	1	100%	1	100%			
Physiotherapy	0	0%	0	0%	0	0%	1	100%	1	100%			
				1	ALL A	AREAS							
										All			
639 respondents		ood		sonable		Poor		Opinion		ponses			
Doctor	371	60%	193	31%	59	9%	0	0%	623	100%			
District Nurse	91	68%	31	23%	4	3%	8	6%	134	100%			
Health Visitor	30	49%	18	30%	4	7%	9	15%	61	100%			
Home Help	13	31%	9	21%	7	17%	13	31%	42	100%			
Ambulance	95	75%	17	13%	4	3%	11	9%	127	100%			
Maternity care	13	33%	13	33%	2	5%	11	28%	39	100%			
Chiropody	46	55%	15	18%	13	15%	10	12%	84	100%			
Equipment loan	31	55%	9	16%	5	9%	11	20%	56	100%			
Meals on Wheels	8	35%	2	9%	1	4%	12	52%	23	100%			
Counselling	8	19%	8	19%	14	33%	13	30%	43	100%			
Physiotherapy	44	40%	23	21%	32	29%	10	9%	109	100%			

		ALL AREAS – Exc	luding 'No opinon's	
			Good or	
	Good	Reasonable	Reasonable	Poor
Ambulance	82%	15%	97%	3%
District Nurse	72%	25%	97%	3%
Health Visitor	58%	35%	93%	8%
Maternity care	46%	46%	92%	7%
Meals on Wheels	73%	18%	91%	9%
Doctor	60%	31%	91%	9%
Equipment loan	69%	20%	89%	11%
Chiropody	62%	20%	82%	18%
Home Help	45%	31%	76%	24%
Physiotherapy	44%	23%	67%	32%
Counselling	27%	27%	54%	47%

Summarising results just for respondents who had an opinion, it can be seen that the highest satisfaction level is for the ambulance service: 82% rating them as good and 97% rating them as good or reasonable.

Most other services also rank highly on the satisfaction scale, except for Counselling Services (47% dissatisfaction) and Physiotherapy services (32% dissatisfaction).

Question 32 : Which, if any, of the following crimes and anti-social behaviour concern you in the Alcester area because you have personally been affected by them in the past 18 months?

Q32 Crime & anti	1		_		Kinw	Kinwarton		Arrow		hton	ALL AREAS	
social behaviour	Alce	ester	Gre	een								
Theft	39	11.1%	3	10.7%	12	16.9%	2	16.7%	1	20.0%	57	12.2%
Mugging	8	2.3%	1	3.6%	4	5.6%	0	0.0%	0	0.0%	13	2.8%
Vandalism	166	47.4%	10	35.7%	35	49.3%	4	33.3%	2	40.0%	217	46.6%
Drunkeness	176	50.3%	10	35.7%	24	33.8%	4	33.3%	2	40.0%	216	46.4%
Other	29	8.3%	1	3.6%	8	11.3%	2	16.7%	0	0.0%	40	8.6%
Not concerned	85	24.3%	9	32.1%	16	22.5%	3	25.0%	3	60.0%	116	24.9%
No. repondents	350		28		71		12		5		466	

Biggest worries are vandalism & drunkenness, with nearly half the respondents feeling concerned.

'Other' anti-social behaviour causing concern included fireworks (1 respondent), initimidating youths (14 respondents) and drug use (5 respondents).

Question 33: Are there any areas in the Alcester area in which you feel unsafe?

Q33 Unsafe	Alcester (incl		Ove	versley Kinwarton		Arrow		Coughton		ALL AREAS		
locations	Alcester		Green									
Yes	291	63%	19	53%	69	66%	11	65%	2	28.6%	392	62.4%
No	149	32%	14	39%	31	30%	6	35%	5	71.4%	205	32.6%
No opinion	24	5%	3	8%	4	4%	0	0%	0	0.0%	31	4.9%
No. repondents	464				104		17		7		628	

How does this break down by age?

Locations noted:

Location	No. respondents noting it	
Hopkins Precinct	336	
High St	81	
Moorfield Park	25	
Conway estate/ fields	23	
General Park Areas	11	
Tueries	11	
Bulls Head Yard	5	
Malt Mill Lane	4	
Nature reserve	3	
Greig Centre	2	
Bleachfield St footpath/park	2	
Bleachfield St – Swan Car park	2	
Priory Rd bus stop	1	
High School Bus Park	1	
Evesham St	1	
Public toilets	1	
At weekends	9	
Evenings/ night	99	

Question 34: What do you think of the state of the following?

Q34 State of	Alcester (Incl Alcester Heath)									
roads etc			I	Alceste	er (Incl	Alceste	r Hea		I	
512 respondents	G	ood	Reas	onable	P	oor	Or	No pinion	All Re	sponses
Roads	85	17%	284	57%	124	25%	1	0%	494	100%
Pavements	86	17%	277	55%	138	28%	0	0%	501	100%
Verges	69	15%	273	58%	121	26%	7	1%	470	100%
Street Lights	183	38%	246	51%	48	10%	3	1%	480	100%
Public toilets	123	28%	201	47%	74	17%	34	8%	432	100%
					Overslo	ey Greei	า			
								No		
42 respondents		ood		onable		oor	Opinion			sponses
Roads	8	20%	16	39%	17	41%	0	0%	41	100%
Pavements	8	19%	20	48%	14	33%	0	0%	42	100%
Verges	6	15%	21	51%	14	34%	0	0%	41	100%
Street Lights	17	44%	17	44%	5	13%	0	0%	39	100%
Public toilets	9	26%	18	53%	5	15%	2	6%	34	100%
					Kinv	varton				
	Cood				_			No		
115 respondents				onable		oor	_	oinion	1	sponses
Roads	13	12%	78	70%	20	18%	0	0%	111	100%
Pavements	16	14%	67	59%	29	26%	1	1%	113	100%
Verges	19	18%	62	58%	23	22%	2	2%	106	100%
Street Lights	37	33%	60	54%	13	12%	1	1%	111	100%
Public toilets	24	24%	51	51%	14	14%	11	11%	100	100%
			T		Ar	row		No	T	
20 respondents	G	ood	Reas	onable	P	oor		oinion	All Re	sponses
Roads	2	10%	16	80%	2	10%	0	0%	20	100%
Pavements	4	20%	13	65%	3	15%	0	0%	20	100%
Verges	2	11%	13	68%	4	21%	0	0%	19	100%
Street Lights	7	37%	8	42%	3	16%	1	5%	19	100%
Public toilets	2	13%	10	63%	3	19%	1	6%	16	100%
					Cou	ghton				
								No		
8 respondents		ood		onable	P	oor	Op	pinion		sponses
Roads	1	13%	6	75%	1	13%	0	0%	8	100%
Pavements	1	13%	5	63%	2	25%	0	0%	8	100%
Verges	1	13%	4	50%	3	38%	0	0%	8	100%
Street Lights	2	25%	3	38%	3	38%	0	0%	8	100%
Public toilets	2	40%	2	40%	0	0%	1	20%	5	100%
					ALL A	AREAS				
697 respondents	G	ood	Reas	onable	P	oor	1	No pinion	All Re	esponses
Roads	109	16%	400	59%	164	24%	1	0%	674	100%
Pavements	115	17%	382	56%	186	27%	1	0%	684	100%
Verges	97	15%	373	58%	165	26%	9	1%	644	100%
Street Lights	246	37%	334	51%	72	11%	5	1%	657	100%
Public toilets	160	27%	282	48%	96	16%	49	8%	587	100%

No particular areas of concern here. Following comments added: Not enough public toilets/ need o be open longer \rightarrow 4 / 2 respondents Too may pot holes in roads \rightarrow 4 respondents Need more street lights \rightarrow 7 respondents

Question 35 : Would you use any of the following if they were available in the Alcester area?

Q35 Waste &	Alcester (incl		Oversley		Kinwarton		Arrow		Coughton		ALL AREAS	
Recycling	Alcester		Gre	een								
Bottle bank	277	68.9%	23	71.9%	63	68.5%	14	77.8%	6	85.7%	383	69.5%
Bulk rubbish tip	296	73.6%	25	78.1%	68	73.9%	14	77.8%	5	71.4%	408	74.0%
Garden waste skip	207	51.5%	13	40.6%	47	51.1%	8	44.4%	4	57.1%	279	50.6%
Newspaper bank	223	55.5%	16	50.0%	64	69.6%	10	55.6%	4	57.1%	317	57.5%
Clothing bank	234	58.2%	19	59.4%	58	63.0%	10	55.6%	5	71.4%	326	59.2%
Can bank	229	57.0%	15	46.9%	52	56.5%	9	50.0%	4	57.1%	309	56.1%
No. repondents	402		32		92		18		7		551	

17 respondents added that they would like plastic recycling facilities

Question 36: If you usually shop in Alcester is it because?

Q36 Shopping in	Alcester (incl		Oversley		Kinw	Kinwarton		Arrow		hton	ALL AREAS	
Alcester	Alce	ester	Gre	een								
Good value	143	27.6%	14	33.3%	28	24.8%	10	47.6%	1	12.5%	196	27.9%
Support local shops	393	75.9%	37	88.1%	84	74.3%	18	85.7%	7	87.5%	539	76.8%
Social contact	191	36.9%	13	31.0%	43	38.1%	9	42.9%	1	12.5%	257	36.6%
Saves time	235	45.4%	26	61.9%	59	52.2%	11	52.4%	3	37.5%	334	47.6%
Saves transport	227	43.8%	18	42.9%	50	44.2%	12	57.1%	2	25.0%	309	44.0%
No transport to shop	53	10.2%	4	9.5%	6	5.3%	0	0.0%	0	0.0%	63	9.0%
Last minute' items	276	53.3%	21	50.0%	69	61.1%	10	47.6%	2	25.0%	378	53.8%
Other	2	0.4%	0	0.0%	2	1.8%	0	0.0%	0	0.0%	4	0.6%
No. repondents	518		42		113		21		8		702	

Question 37: What are your views on local social facilities for?

Q37 Social Facilities		Alcester (Incl Alcester Heath)											
428 respondents	G	ood	Reas	onable	·	Poor	Or	No pinion	All Responses				
Children up to 16	50	16%	110	36%	137	44%	12	4%	309	100%			
Young people 17- 25	17	6%	71	24%	196	66%	15	5%	299	100%			
People 26-60	55	17%	201	63%	49	15%	14	4%	319	100%			
People over 60	107	31%	167	49%	44	13%	25	7%	343	100%			
					Oversley Green								
								No	All				
34 respondents	G	ood	Reas	onable	ı	Poor	Op	oinion	Responses				
Children up to 16	2	12%	7	41%	7	41%	1	6%	17	100%			
Young people 17- 25	1	7%	6	43%	6	43%	1	7%	14	100%			
People 26-60	6	24%	13	52%	4	16%	2	8%	25	100%			
People over 60	6	23%	15	58%	4	15%	1	4%	26	100%			

					Kin	warton				
								No		All
100 respondents	G	ood	Reas	onable	F	Poor	Op	oinion	Res	ponses
Children up to 16	7	10%	27	38%	37	51%	1	1%	72	100%
Young people 17-										
25	1	1%	20	28%	47	65%	4	6%	72	100%
People 26-60	14	18%	49	61%	15	19%	2	3%	80	100%
People over 60	27	36%	31	41%	14	18%	4	5%	76	100%
					A	rrow				
								No		All
18 respondents		ood		onable		Poor	-	pinion	 	ponses
Children up to 16	3	25%	4	33%	5	42%	0	0%	12	100%
Young people 17- 25	1	8%	4	33%	7	58%	0	0%	12	100%
People 26-60	2	18%	8	73%	1	9%	0	0%	11	100%
People over 60	2	20%	6	60%	1	10%	1	10%	10	100%
					Co	ughton				
								No		All
7 respondents	G	ood	Reas	onable	Poor		Opinion		Res	ponses
Children up to 16	1	20%	2	40%	2	40%	0	0%	5	100%
Young people 17- 25	0	0%	0	0%	4	100%	0	0%	4	100%
People 26-60	2	50%	1	25%	1	25%	0	0%	4	100%
People over 60	2	33%	1	17%	2	33%	1	17%	6	100%
					ALL	AREAS	<u> </u>			
								No		All
587 respondents	G	ood	Reas	onable	F	Poor	Op	pinion	Res	ponses
Children up to 16	63	15%	150	36%	188	45%	14	3%	415	100%
Young people 17- 25	20	5%	101	25%	260	65%	20	5%	401	100%
People 26-60	79	18%	272	62%	70	16%	18	4%	439	100%
People over 60	144	31%	220	48%	65	14%	32	7%	461	100%

Areas of concern: 65% of respondents thought facilities for 17-25 age group are poor 45% felt facilities for children up to 16 are poor.

Analysis by age might be interesting.

Question 38 : In relation to educational facilities, does Alcester Parish need any of the following?

Q38 Educational	Alcest	er (incl	Ove	Oversley		Kinwarton		Arrow		hton	ALL A	REAS
facilities	Alce	ester	Gr	Green		- 1						
Nursery school	23	8.3%	0	0.0%	1	1.6%	0	0.0%	0	0.0%	24	6.5%
Playgroups	22	7.9%	0	0.0%	3	4.8%	1	9.1%	0	0.0%	26	7.0%
Childminders	22	7.9%	1	6.3%	3	4.8%	1	9.1%	0	0.0%	27	7.3%
Full day care	19	6.8%	0	0.0%	0	0.0%	1	9.1%	0	0.0%	20	5.4%
After school clubs	135	48.6%	5	31.3%	27	42.9%	5	45.5%	2	66.7%	174	46.9%
Holiday play scheme	107	38.5%	5	31.3%	23	36.5%	4	36.4%	1	33.3%	140	37.7%
Adult education	182	65.5%	13	81.3%	39	61.9%	8	72.7%	2	66.7%	244	65.8%
Other	1	0.4%	1	6.3%	1	1.6%	0	0.0%	0	0.0%	3	0.8%
No. repondents	278		16		63		11		3		371	

Particular issues: 66% want more adult education; 47% want after school clubs and 38% want holiday play schemes.

Question 39: What is most important to you about the Alcester area?

Q39 Most	Alcest	er (incl	Oversle	Oversley Green		Kinwarton		Arrow		hton	ALL AREAS	
important	Alceste	r Heath)										
Schools/ education	110	22.9%	3	7.7%	23	20.4%	4	19.0%	3	33.3%	143	21.6%
Access to job	37	7.7%	0	0.0%	3	2.7%	3	14.3%	1	11.1%	44	6.6%
Community	161	33.5%	13	33.3%	44	38.9%	9	42.9%	1	11.1%	228	34.4%
Environment	135	28.1%	17	43.6%	34	30.1%	5	23.8%	2	22.2%	193	29.1%
Situation	15	3.1%	2	5.1%	3	2.7%	0	0.0%	1	11.1%	21	3.2%
Other	0	0.0%	0	0.0%	1	0.9%	0	0.0%	0	0.0%	1	0.2%
Not Sure	23	4.8%	4	10.3%	5	4.4%	0	0.0%	1	11.1%	33	5.0%
No. repondents	481	100%	39	100%	113	100%	21	100%	9	100%	663	100%

Top 3 factors: Community; Environment & Schools/ education

Question 40 : Do you think that the traffic problems in the Alcester area are related to any of the following?

Q40 Traffic	Alcest	er (incl	Oversle	Oversley Green		arton	Arrow		Coughton		ALL AREAS	
problems	Alceste	r Heath)										
Congestion	221	50.5%	11	31.4%	50	49.5%	9	50.0%	4	57.1%	295	49.2%
Lack of parking	212	48.4%	13	37.1%	41	40.6%	8	44.4%	3	42.9%	277	46.2%
Lorry traffic	126	28.8%	11	31.4%	35	34.7%	5	27.8%	4	57.1%	181	30.2%
Pedestrian/vehicle con	103	23.5%	7	20.0%	28	27.7%	6	33.3%	0	0.0%	144	24.0%
Traffic speed	108	24.7%	7	20.0%	15	14.9%	5	27.8%	2	28.6%	137	22.9%
Need wider footpaths	23	5.3%	2	5.7%	4	4.0%	0	0.0%	0	0.0%	29	4.8%
Need pedestrianisatio	44	10.0%	0	0.0%	10	9.9%	3	16.7%	0	0.0%	57	9.5%
Need traffic regs	32	7.3%	2	5.7%	5	5.0%	2	11.1%	0	0.0%	41	6.8%
Need public transport	40	9.1%	3	8.6%	11	10.9%	0	0.0%	0	0.0%	54	9.0%
Need 'park & ride'	4	0.9%	0	0.0%	2	2.0%	1	5.6%	0	0.0%	7	1.2%
No problems	12	2.7%	2	5.7%	2	2.0%	0	0.0%	1	14.3%	17	2.8%
No. repondents	438		35		101		18		7		599	

The following specific traffic problems were noted:

Issue	No. Respondents
High St crossings	13
High St pedestrianisation	6
Flashing speed awareness signs	6
Parking/Cycling on pavements	6/3
Speed bumps	4
Parking on double yellow lines in High St	3
Lorry parking & traffic	2
More public transport	2
Parking at top end of Station Rd	1
Stop parking on Priory Rd	1
Stop parking on Henley St	1
Traffic calming in St Faiths Rd	1

Question 41: In relation to local footpaths and bridleways, can you answer the following questions?

Q41 Footpaths			Alceste	er (Incl A	lceste	er Heath)				
447 respondents		Yes	l	No OF	No	Opinion	All Responses			
Know where paths										
are	334	76%	104	24%	4	1%	442	100%		
Use w/o difficulty	252	76%	55	17%	24	7%	331	100%		
Well signposted	195	59%	108	32%	30	9%	333	100%		
Help maintain them?	71	26%	183	67%	20	7%	274	100%		
				Oversley	Gree	n				
39 respondents		Yes		No	No	Opinion	All Re	esponses		
Know where paths										
are	34	92%	3	8%	0	0%	37	100%		
Use w/o difficulty	25	76%	8	24%	0	0%	33	100%		
Well signposted	19	63%	9	30%	2	7%	30	100%		
Help maintain them?	4	14%	22	79%	2	7%	28	100%		
				Kinwa	rton					
106 respondents		Yes	l	No	No	Opinion	All Re	esponses		
Know where paths										
are	84	79%	21	20%	1	1%	106	100%		
Use w/o difficulty	67	81%	11	13%	5	6%	83	100%		
Well signposted	46	57%	26	32%	9	11%	81	100%		
Help maintain them?	17	24%	45	64%	8	11%	70	100%		
				Arro	_					
20 respondents		Yes	l	No	No	Opinion	All Re	esponses		
Know where paths										
are	16	80%	3	15%	1	5%	20	100%		
Use w/o difficulty	11	65%	5	29%	1	6%	17	100%		
Well signposted	6	40%	7	47%	2	13%	15	100%		
Help maintain them?	7	50%	6	43%	1	7%	14	100%		
			T	Cougl	1					
7 respondents		Yes	l	No	No	Opinion	All Re	esponses		
Know where paths	_	740/		000/		00/	7	4000/		
are	5	71%	2	29%	0	0%	7	100%		
Use w/o difficulty	5	100%	0	0%	0	0%	5	100%		
Well signposted	4	67%	1	17%	1	17%	6	100%		
Help maintain them?	1	25%	2	50%	•	25%	4	100%		
			Ι .	ALL AF	Т					
619 responses		Yes		No	No	Opinion	All Re	esponses		
Know where paths	472	770/	122	220/	6	10/	610	1000/		
l lee w/e difficulty	473	77%	133	22%	6	1%	612	100%		
Use w/o difficulty	360	77%	79	17%	30	6%	469	100%		
Well signposted	270	58%	151	32%	44	9%	465	100%		
Help maintain them?	100	26%	258	66%	32	8%	390	100%		

¹ respondent noted that the footpath near Greig Hall is dangerous and 8 respondents noted that footpaths had become badly overgrown. 3 respondents said there should be more dog and litter bins.

Question 42 : What are your views on the standard of the following services in the Alcester Area?

Q42 Standard of	Alcest	er (incl	Oversle	y Green	Kinw	arton	Arr	ow	Coug	hton	ALL A	REAS
following 'Good'	Alceste	r Heath)										
Fire service	276	90.5%	19	67.9%	52	82.5%	7	70.0%	6	100.0%	360	87.4%
Police service	115	37.7%	8	28.6%	15	23.8%	2	20.0%	6	100.0%	146	35.4%
Ambulance (emergency)	180	59.0%	15	53.6%	32	50.8%	5	50.0%	3	50.0%	235	57.0%
Hospital transport	55	18.0%	6	21.4%	18	28.6%	1	10.0%	0	0.0%	80	19.4%
No. repondents	305		28		63		10		6		412	

NB.. this question had responses 1=good, 2=reasonable, 3=poor, 4=no opinion. BUT a software error prevented 2-4 being entered. We assume the results are for '1s' but we did provide a spreadsheet for Q42 responses to be entered in to. If this is available, it would provide a better analysis.

7 respondents noted that the police station is not open 24 hours a day and that there is insufficient police presence in the town.

Question 43: Which of the following would most improve Alcester?

Q43 Improvements				Alcester	(Incl	Alceste	Heath	1)		
-										All
447 respondents	(Freat	Rea	sonable	Li	mited	Le	east	Res	ponses
Leisure centre	51	26%	30	15%	37	19%	79	40%	197	100%
Arts centre	33	16%	47	23%	59	29%	65	32%	204	100%
Children's play area	48	22%	94	44%	42	19%	32	15%	216	100%
Better security	201	63%	85	27%	23	7%	10	3%	319	100%
Flowers/shrubs/tidy	61	25%	99	40%	55	22%	33	13%	248	100%
Street entertainment	16	8%	34	17%	30	15%	115	59%	195	100%
More seating	74	28%	90	34%	50	19%	51	19%	265	100%
Other	117	94%	4	3%	1	1%	2	2%	124	100%
				0,	versle	y Greer	<u> </u>			
									All	
37 respondents		Freat	Rea	sonable	Li	mited	Le	east	Res	ponses
Leisure centre	5	19%	3	12%	4	15%	14	54%	26	100%
Arts centre	3	14%	7	33%	6	29%	5	24%	21	100%
Children's play area	2	9%	13	59%	5	23%	2	9%	22	100%
Better security	11	37%	12	40%	6	20%	1	3%	30	100%
Flowers/shrubs/tidy	10	33%	7	23%	8	27%	5	17%	30	100%
Street entertainment	2	6%	8	26%	6	19%	15	48%	31	100%
More seating	8	25%	14	44%	6	19%	4	13%	32	100%
Other	10	100%	0	0%	0	0%	0	0%	10	100%
					Kinw	arton				
										All
109 respondents	_	Freat		sonable	+	mited		east	1	ponses
Leisure centre	12	21%	7	12%	22	38%	17	29%	58	100%
Arts centre	4	7%	17	29%	22	37%	16	27%	59	100%
Children's play area	15	23%	24	36%	17	26%	10	15%	66	100%
Better security	53	65%	21	26%	6	7%	2	2%	82	100%
Flowers/shrubs/tidy	13	17%	36	48%	18	24%	8	11%	75	100%
Street entertainment	3	5%	9	15%	15	25%	32	54%	59	100%
More seating	12	16%	31	42%	18	25%	12	16%	73	100%
Other	30	94%	2	6%	0	0%	0	0%	32	100%

	Arrow									
										All
20 respondents		reat	Rea	Reasonable		mited	Le	east	Res	ponses
Leisure centre	4	40%	1	10%	4	40%	1	10%	10	100%
Arts centre	2	20%	3	30%	2	20%	3	30%	10	100%
Children's play area	4	31%	4	31%	4	31%	1	8%	13	100%
Better security	10	67%	2	13%	2	13%	1	7%	15	100%
Flowers/shrubs/tidy	4	40%	3	30%	2	20%	1	10%	10	100%
Street entertainment	0	0%	1	10%	4	40%	5	50%	10	100%
More seating	1	9%	4	36%	3	27%	3	27%	11	100%
Other	5	100%	0	0%	0	0%	0	0%	5	100%
	Coughton									
							All			
5 respondents		Freat	<u> </u>	Reasonable		Limited		Least		ponses
Leisure centre	0	0%	3	100%	0	0%	0	0%	3	100%
Arts centre	1	33%	2	67%	0	0%	0	0%	3	100%
Children's play area	2	50%	2	50%	0	0%	0	0%	4	100%
Better security	1	33%	1	33%	1	33%	0	0%	3	100%
Flowers/shrubs/tidy	2	67%	0	0%	1	33%	0	0%	3	100%
Street entertainment	0	0%	1	33%	1	33%	1	33%	3	100%
More seating	1	33%	1	33%	1	33%	0	0%	3	100%
Other	1	100%	0	0%	0	0%	0	0%	1	100%
					ALL A	AREAS				
			_				_		_	All
618 respondents		Freat		sonable	+	mited	-	east		ponses
Other	163	95%	6	3%	1	1%	2	1%	172	100%
Better security	276	61%	121	27%	38	8%	14	3%	449	100%
Flowers/shrubs/tidy	90	25%	145	40%	84	23%	47	13%	366	100%
More seating	96	25%	140	36%	78	20%	70	18%	384	100%
Leisure centre	72	24%	44	15%	67	23%	111	38%	294	100%
Children's play area	71	22%	137	43%	68	21%	45	14%	321	100%
Arts centre	43	14%	76	26%	89	30%	89	30%	297	100%
Street entertainment	21	7%	53	18%	56	19%	168	56%	298	100%

Other improvements:

Improvement	No. Respondents
Swimming Pool	97
Litter removal	17
More road sweeping/ grass cutting	10
Youth Club/ activities	9
Cinema	7
Cycling track	7
Ban on sandwich boards/ goods on	7
pavements	
Facilities for teenagers	7
Better drains & address flooding	6
More parking spaces	3
Stop High St/ Town Hall parking	3
Exercise for working people	2
Dropped Kerbs	2
Improved play areas	2
High St Coffee Shop	1
New Health Centre	1

Buddying for elderly	1
Ban fly posting	1
Sports Club	1
Skate Board Area	1
Brooklyn Garage	1
Stratford Rd	1
Better traffic light system – B'ham Rd	1
Cul-de-sac sign on Station Rd	1

Question 44 : Do you think the amount of information available about what's going on in the Alcester area is?

Q44 Information	ALL AREAS									
	G	ood	Reas	onable		Poor	o	No pinion	All Re	esponses
Alcester	195	39%	254	51%	42	9%	3	1%	494	100%
Oversley	15	38%	22	56%	2	5%	0	0%	39	100%
Kinwarton	38	34%	58	52%	13	12%	3	3%	112	100%
Arrow	10	53%	8	42%	1	5%	0	0%	19	100%
Coughton	4	50%	4	50%	0	0%	0	0%	8	100%
All Areas	262	39%	346	51%	58	9%	6	1%	672	100%

⁴ respondents mentioned the need for a public noticeboard in the town centre and one mentioned the possibility of a town website.

Analysis of Responses by Age

Q9 – Is your household / individual unable to move to suitable accommodation because:

This is a household level question – the system will not let you cross-tab a household q to a personal q – age category (q13) is a personal q.

Q21 – If you use the bus, what do you use it for and how often? 1=Often, 2=Occasionally, 3=Never

		School						
	Often	Осс	Never	All				
11-15	0	0	0	0				
16-17	0	0	0	0				
18-24	1	0	0	1				
25-44	1	0	1	2				
45-59	0	0	2	2				
60-64	0	0	2	2				
65-74	0	0	1	1				
75-84	0	0	3	3				
85+	0	1	0	1				
	2	1	9	12				

	Work						
	Often	Осс	Never	All			
11-15	0	0	0	0			
16-17	0	0	0	0			
18-24	0	0	0	0			
25-44	5	5	0	10			
45-59	1	6	2	9			
60-64	0	1	2	3			
65-74	0	1	1	2			
75-84	0	0	3	3			
85+	0	1	0	1			
	6	14	8	28			

Out of 28 answering this q, 20 (71%) use bus often or occasionally to go to work. More prevalent in younger workers, but due to small no. responding, this is not too meaningful.

	Shopping									
	Often	Осс	Never	All	% Often/Occasional					
11-15	0	0	0	0						
16-17	0	0	0	0						
18-24	0	1	0	1						
25-44	1	22	1	24	92%					
45-59	0	23	2	25	92%					
60-64	5	18	0	23	78%					
65-74	4	34	1	39	87%					
75-84	8	35	3	46	76%					
85+	4	9	0	13	69%					
	22	142	7	171	83%					

Would appear the older the respondent the less likely they are to use the bus to go shopping.

Medical Visits								
					Oft/			
	Often	Осс	Never	All	Осс			
11-15	0	0	0	0				
16-17	0	0	0	0				
18-24	0	0	0	0				
25-44	1	2	2	5	60%			
45-59	0	1	2	3	33%			
60-64	0	0	2	2	0%			
65-74	1	3	1	5	80%			
75-84	1	6	3	10	70%			
85+	0	2	0	2	100%			
	3	14	10	27	63%			

Would appear that elderly more likely to use the bus for medical visits, but sample size too small to be clear.

					Oft/
	Often	Осс	Never	All	Осс
11-15	0	0	0	0	
16-17	0	0	0	0	
18-24	0	1	0	1	100%
25-44	1	20	1	22	95%
45-59	1	18	2	21	90%
60-64	1	7	0	8	100%
65-74	6	22	1	29	97%
75-84	8	19	3	30	90%
85+	2	2	0	4	100%
	19	89	7	115	94%

Use of bus for social/ leisure high in all age groups, except sample size too small to be significant in some age groups.

					Oft/
	Often	Осс	Never	All	Осс
11-15	0	0	0	0	
16-17	0	0	0	0	
18-24	0	0	0	0	
25-44	0	2	1	3	67%
45-59	0	3	2	5	60%
60-64	0	1	0	1	100%
65-74	1	6	1	8	88%
75-84	1	1	2	4	50%
85+	0	2	0	2	100%
	2	15	6	23	74%

Small samples – no clear age conclusions.

Q22: Is S	peeding [*]	Traffic a	a Problem in Alcester?)	
	Yes	No	No opinion	All	% Yes
11-15	0	0	0	0	
16-17	0	0	0	0	
18-24	3	1	0	4	small sample
25-44	54	69	4	127	43%
45-59	84	98	6	188	45%
60-64	58	36	0	94	62%
65-74	89	44	6	139	64%
75-84	70	28	6	104	67%
85+	16	5	0	21	76%
	374	281	22	677	55%

Views on speeding increase with age.

Q24: Is	there a	a need f	or mor	e types	of the	followir	ng acco	modati	on in th	ne Alces	ster ar	ea?								
	Priv	vate																		
	Rer	nted	LA/	HA	Ow	ned	Sha	ared	Shelf	tered	Ada	pted	Rest	ricted	Low	Cost	Ot	ther	No	ne
11-15	0	0%	0	0%	0	0%	0	0%	0	0%	0	0%	0	0%	0	0%	0	0%	0	0%
16-17	0	0%	0	0%	0	0%	0	0%	0	0%	0	0%	0	0%	0	0%	0	0%	0	0%
18-24	1	2%	2	1%	0	0%	1	1%	0	0%	0	0%	0	0%	3	2%	0	0%	0	0%
25-44	18	30%	24	15%	17	24%	24	32%	3	4%	2	7%	37	23%	46	23%	0	0%	33	21%
45-59	16	26%	43	27%	27	38%	18	24%	18	25%	7	26%	55	34%	60	30%	2	29%	42	27%
60-64	8	13%	20	13%	8	11%	15	20%	6	8%	6	22%	23	14%	26	13%	2	29%	20	13%
65-74	7	11%	35	22%	15	21%	13	18%	20	28%	9	33%	23	14%	33	17%	3	43%	33	21%
75-84	7	11%	31	19%	4	6%	3	4%	20	28%	3	11%	20	12%	25	13%	0	0%	23	15%
85+	4	7%	4	3%	0	0%	0	0%	4	6%	0	0%	6	4%	4	2%	0	0%	5	3%
	61		159		71		74		71		27		164		197		7		156	
	10%		26%		12%		12%		12%		4%		27%		33%		1%		26%	
Total pe	ersons r	espond	ing:																601	

Younger people want: more rentals, owned, shared ownership, restricted (to locals) and low cost housing.

Older people want: more sheltered, adapted, other.

26% of all respondents want no additional housing – no clear age pattern to these.

		riendly are the pa	avements	in your area fo	or the dis	sabled,
	Good	Reasonable	Poor	No opinion	All	% Poor
11-15	0	0	0	0	0	
16-17	0	0	0	0	0	
18-24	1	2	1	0	4	small sample
25-44	35	60	23	6	124	19%
45-59	33	88	45	12	178	25%
60-64	13	52	23	2	90	26%
65-74	21	58	59	5	143	41%
75-84	11	47	49	4	111	44%
85+	4	10	10	0	24	42%
	118	317	210	29	674	31%

Q29: Do y			problem	disability which
	Yes	No	All	% Yes
11-15	0	0	0	
16-17	0	0	0	
18-24	0	4	4	small sample
25-44	6	122	128	5%
45-59	20	168	188	11%
60-64	12	81	93	13%
65-74	28	111	139	20%
75-84	36	74	110	33%
85+	10	13	23	43%
	112	573	685	16%

Q30: Do you have any difficulty in getting the following? 1=Often, 2=Occasionally, 3=Never

1 011011,	2 000		ıııy, 3=ive ospital	<u> </u>	
	Often	Осс	Never	All	Oft/ Occ
11-15	0	0	0	0	
16-17	0	0	0	0	
18-24	0	0	0	0	
25-44	8	12	6	26	77%
45-59	11	23	8	42	81%
60-64	4	14	0	18	100%
65-74	20	17	8	45	82%
75-84	7	22	5	34	85%
85+	1	4	0	5	100%
	51	92	27	170	84%
		D	octor		
	Often	Осс	Never	All	Oft/ Occ
11-15	0	0	0	0	
16-17	0	0	0	0	
18-24	0	2	0	2	
25-44	25	35	3	63	95%
45-59	35	43	5	83	94%
60-64	9	16	6	31	81%
65-74	17	23	7	47	85%
75-84	12	20	7	39	82%
85+	2	3	0	5	100%
	100	142	28	270	90%
		Ch	emist		
	Often	Осс	Never	All	Oft/ Occ
11-15	0	0	0	0	
16-17	0	0	0	0	
18-24	0	1	0	1	
25-44	0	8	8	16	50%
45-59	2	11	13	26	50%
60-64	0	0	9	9	0%
65-74	3	5	14	22	36%
75-84	6	5	11	22	50%
85+	0	1	0	1	100%
	11	31	55	97	43%

		Chire	ppodist		
	Often	Осс	Never	All	Oft/ Occ
11-15	0	0	0	0	
16-17	0	0	0	0	
18-24	0	0	0	0	
25-44	1	1	3	5	40%
45-59	3	7	8	18	56%
60-64	2	2	2	6	67%
65-74	8	4	8	20	60%
75-84	4	7	8	19	58%
85+	1	2	0	3	100%
	19	23	29	71	59%
			tician		0070
	Often	Осс	Never	All	Oft/ Occ
11-15	0	0	0	0	010 000
16-17	0	0	0	0	
18-24	1	0	0	1	
25-44	0	1	8	9	11%
45-59	4	3	13	20	35%
60-64	1	3 1	9	11	
65-74	4	3	13		18%
•	6			20	35%
75-84		2	12	20	40%
85+	0	2	0	2	100%
	16	12	55	83	34%
		De	ntist		
	Often	Осс	Never	All	Oft/ Occ
11-15	0	0	0	0	
16-17	0	0	0	0	
18-24	0	2	0	2	
25-44	19	10	3	32	91%
45-59	19	17	9	45	80%
60-64	11	7	9	27	67%
65-74	19	8	7	34	79%
75-84	11	6	12	29	59%
85+	1	3	0	4	100%
	80	53	40	173	77%
		Other	Medical		
	Often	Осс	Never	All	Oft/ Occ
11-15	0	0	0	0	
16-17	0	0	0	0	
18-24	1	0	0	1	
25-44	3	2	2	7	71%
45-59	4	5	1	10	90%
60-64	0	2	1	3	67%
65-74	3	5	5	13	62%
75-84	2	2	3	7	57%
85+	0	0	0	0	
	13	16	12	41	71%

Q31: If you have used any of the following services which cover the Alcester area during the last year, how do you rate the service? 1=Good; 2=Reasonable; 3=Poor; 4=No Opinion

	Doctor							Distric	t Nurse				
						.							Good
	Good	Reas.	Poor	No Opin.	All	Good/ Reas		Good	Reas.	Poor	No Opin.	All	/ Reas
11-15	0	0	0	0 0	0	Neas		0	0	0	0 piii.	0	Reas
16-17	0	0	0	0	0			0	0	0	0	0	
18-24	1	2	0	0	3			0	1	0	0	1	
25-44	55	44	17	0	116	85%		18	7	1	2	28	89%
45-59	84	62	22	0	168	87%		16	5	2	3	26	81%
60-64	56	23	7	0	86	92%		11	7	0	0	18	100%
65-74	81	36	7	0	124	94%		21	5	1	2	29	90%
75-84	75	18	4	0	97	96%		18	5	0	1	24	96%
85+	12	6	1	0	19	95%		5	0	0	0	5	100%
	364	191	58	0	613	91%		89	30	4	8	131	91%
	Health \					0170	H	Home					0.70
									p				
				No		Good/					No		Good/
	Good	Reas.	Poor	Opin	All	Reas		Good	Reas.	Poor	Opin	All	Reas
11-15	0	0	0	0	0			0	0	0	0	0	
16-17	0	0	0	0	0			0	0	0	0	0	
18-24	1	0	0	0	1			0	0	0	0	0	
25-44	21	11	3	0	35	91%		1	1	0	3	5	40%
45-59	1	2	1	3	7	43%		1	2	3	3	9	33%
60-64	1	2	0	1	4	75%		3	2	1	2	8	63%
65-74	3	1	0	2	6	67%		1	2	1	2	6	50%
75-84	2	2	0	3	7	57%		3	2	1	3	9	56%
85+	1	0	0	0	1	100%		4	0	1	0	5	80%
	30	18	4	9	61	79%		13	9	7	13	42	52%
	Ambula	ance						Materni	ty Care				
				No		Good/					No		Good/
	Good	Reas.	Poor	Opin	All	Reas		Good	Reas.	Poor	Opin.	All	Reas
11-15	0	0	0	0	0	11000		0	0	0	0	0	11000
16-17	Ö	0	0	0	0			0	0	0	0	0	
18-24	1	1	0	0	2			1	0	0	0	1	
25-44	7	2	0	3	_ 12	75%		10	9	0	1	20	95%
45-59	24	4	2	3	33	85%		0	1	1	3	5	20%
60-64	10	3	0	2	15	87%		0	1	0	2	3	33%
65-74	20	1	2	2	25	84%		1	1	0	2	4	50%
75-84	24	6	0	1	31	97%		0	1	0	3	4	25%
85+	7	0	0	0	7	100%		1	0	0	0	1	100%
	93	17	4	11	12 5	88%		13	13	1	11	38	68%

	Chirop	ody					Loan c	of Medic	al Equi _l	pment		
	 Good	Reas.	Poor	No Opin.	All	Good/ Reas	Good	Reas.	Poor	No Opin.	All	Good/ Reas
11-15	0	0	0	0	0		0	0	0	0	0	
16-17	0	0	0	0	0		0	0	0	0	0	
18-24	0	0	0	0	0		0	0	0	0	0	
25-44	4	1	1	3	9	56%	0	1	2	3	6	17%
45-59	8	4	2	2	16	75%	8	2	2	3	15	67%
60-64	3	2	0	2	7	71%	3	3	1	1	8	75%
65-74	8	4	5	2	19	63%	8	1	0	2	11	82%
75-84	16	4	5	1	26	77%	9	2	0	2	13	85%
85+	6	0	0	0	6	100%	3	0	0	0	3	100%
	45	15	13	10	83	72%	31	9	5	11	56	71%

	Meals	on Whe	els				Couns	elling se	ervices			
	Good	Reas.	Poor	No Opin.	All	Good/ Reas	Good	Reas.	Poor	No Opin.	All	Good/ Reas
11-15	0	0	0	0	0		0	0	0	0	0	
16-17	0	0	0	0	0		0	0	0	0	0	
18-24	0	0	0	0	0		0	0	2	0	2	
25-44	0	0	0	2	2	0%	2	3	1	3	9	56%
45-59	1	0	1	3	5	20%	4	1	7	3	15	33%
60-64	3	1	0	2	6	67%	0	2	1	2	5	40%
65-74	1	0	0	2	3	33%	0	1	3	2	6	17%
75-84	2	1	0	3	6	50%	1	1	0	3	5	40%
85+	1	0	0	0	1	100%	0	0	0	0	0	
	8	2	1	12	23	43%	7	8	14	13	42	36%

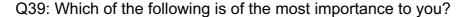
		Physic	therapy	Servic	es		
		Good	Reas.	Poor	No Opin.	All	Good/ Reas
11-15		0	0	0	0	0	
16-17		0	0	0	0	0	
18-24		0	1	1	0	2	
25-44		10	2	5	3	20	60%
45-59		15	6	7	1	29	72%
60-64		3	4	6	1	14	50%
65-74		7	6	7	2	22	59%
75-84		7	4	5	3	19	58%
85+		1	0	1	0	2	50%
	ĺ	43	23	32	10	108	61%

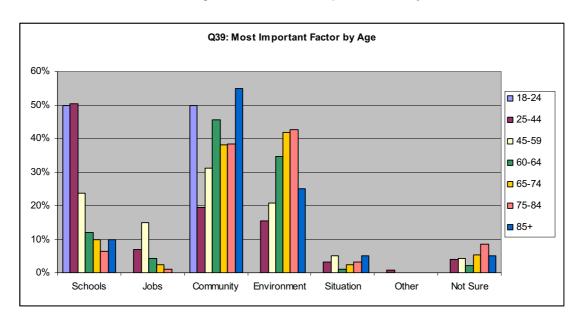
Q32: Which if any, of the following crimes and antisocial behaviour concern you in the Alcester area because you have personally been affected in the past eighteen months?

Q32: Ha	ve you	been affe	ected	by																				
	TI	heft	Mug	ging	Vano	dalism	Druni	keness	C	ther		lot erned												
11-15	0	0%	0	0%	0	0%	0	0%	0	0%	0	0%												
16-17	0	0%	0	0%	0	0%	0	0%	0	0%	0	0%												
18-24	0	0%	1	8%	2	1%	1	0%	0	0%	0	0%												
25-44	16	28%	3	23%	33	16%	52	24%	7	18%	22	19%												
45-59	15	26%	6	46%	66	31%	63	30%	13	33%	26	23%												
60-64	3	5%	0	0%	33	16%	28	13%	5	13%	12	10%												
65-74	10	18%	2	15%	49	23%	48	23%	10	26%	26	23%												
75-84	12	21%	1	8%	27	13%	19	9%	4	10%	28	24%												
85+	1	2%	0	0%	2	1%	2	1%	0	0%	1	1%												
	57	100%	13	100%	212	100%	213	100%	39	100%	115	100%												
	12%		3%		45%		46%		8%		25%													
Total pe	rsons re	sponding	:								466	Total persons responding: 466												

Q37: What are your views on local social facilities for the following groups? 1=good; 2=reasonable; 3=poor; 4=no opinion

		Up to 1	16						17 to 2	:5				
		Good	Reas.	Poor	No Opin.	All	Good/ Reas		Good	Reas.	Poor	No Opin.	All	Good/ Reas
11-15		0	0	0	0	0		İ	0	0	0	0	0	
16-17		0	0	0	0	0			0	0	0	0	0	
18-24		0	1	2	0	3		П	0	1	3	0	4	
25-44		15	33	54	2	104	46%		3	26	61	4	94	31%
45-59		13	52	65	2	132	49%		2	29	92	3	126	25%
60-64		5	21	28	3	57	46%		2	18	37	2	59	34%
65-74		16	31	24	4	75	63%		7	18	42	7	74	34%
75-84		10	9	12	2	33	58%		4	7	17	4	32	34%
85+		3	2	1	1	7	71%		2	2	3	0	7	57%
		62	149	186	14	411	51%		20	101	255	20	396	31%
		26 to 6	0						Over 6	0				
					No		Good/					No		Good/
	Щ	Good	Reas.	Poor	Opin.	All	Reas	Щ	Good	Reas.	Poor	Opin.	All	Reas
11-15		0	0	0	0	0			0	0	0	0	0	
16-17	Щ	0	0	0	0	0		Ш	0	0	0	0	0	
18-24		0	1	2	0	3		Ш	0	0	1	1	2	
25-44		13	65	21	1	100	78%		22	38	5	13	78	77%
45-59		32	89	22	4	147	82%		41	48	8	9	106	84%
60-64		10	49	9	0	68	87%		25	35	9	1	70	86%
65-74		19	38	9	9	75	76%		28	57	24	2	111	77%
75-84		3	21	6	4	34	71%		20	32	14	6	72	72%
85+		2	6	0	0	8	100%		7	6	2	0	15	87%
		79	269	69	18	435	80%		143	216	63	32	454	79%





Q43: Which of the following would most improve Alcester? 1=greatest; 2=reasonable; 3=limited; 4=least

		Leisur	e Centre					Arts C	entre				
	n	Grtst	Reas.	Lmtd	Least	All	Grtst/ Reas	Grtst	Reas.	Lmtd	Least	All	Grtst/ Reas
11-15	П	0	0	0	0	0		0	0	0	0	0	
16-17		0	0	0	0	0		0	0	0	0	0	
18-24		1	0	2	1	4		0	1	0	2	3	
25-44		17	12	12	25	66	44%	10	15	23	17	65	38%
45-59		22	16	27	34	99	38%	15	27	26	36	104	40%
60-64		7	6	14	14	41	32%	6	12	15	12	45	40%
65-74		11	7	11	21	50	36%	6	14	20	12	52	38%
75-84		10	3	1	14	28	46%	6	6	4	10	26	46%
85+		2	0	0	2	4	50%	0	1	1	0	2	50%
		70	44	67	111	292	39%	43	76	89	89	297	40%
	П	24%	15%	23%	38%	100%		14%	26%	30%	30%	100%	

Does not appear to be much age differential – possibly core working ages (25-65) less interested in leisure facilities than young & retired; retired more interested in Arts Centre than other age groups.

		Childre	Children's Play area						Better Security					
		Grtst	Reas.	Lmtd	Least	All	Grtst/ Reas	П	Grtst	Reas.	Lmtd	Least	All	Grtst/ Reas
11-15		0	0	0	0	0			0	0	0	0	0	
16-17		0	0	0	0	0			0	0	0	0	0	
18-24		1	0	1	0	2			2	2	0	0	4	
25-44	П	25	35	13	6	79	76%		50	23	10	1	84	87%
45-59		15	42	26	18	101	56%		74	39	11	6	130	87%
60-64	П	8	19	12	7	46	59%		37	18	5	2	62	89%
65-74		11	27	10	9	57	67%		60	24	7	3	94	89%
75-84		10	12	6	4	32	69%		37	12	4	1	54	91%
85+		0	2	0	1	3	67%		11	2	1	1	15	87%
		70	137	68	45	320	65%		271	120	38	14	443	88%
		22%	43%	21%	14%	100%			61%	27%	9%	3%	100%	

25-44s who show the most interest in play areas – presumably parents of young children.

Age does not appear to be a determinant in views on better security.

		More f	More flowers etc						Street	entertair	ment			
	П	Grtst	Reas.	Lmtd	Least	All	Grtst/ Reas		Grtst	Reas.	Lmtd	Least	All	Grtst/ Reas
11-15		0	0	0	0	0		T	0	0	0	0	0	
16-17		0	0	0	0	0			0	0	0	0	0	
18-24	П	0	0	2	0	2		П	0	0	2	2	4	
25-44	Ī	13	33	20	6	72	64%		6	10	17	34	67	24%
45-59		18	46	31	18	113	57%		7	19	18	51	95	27%
60-64	Ī	14	19	8	8	49	67%		2	10	8	23	43	28%
65-74		26	25	17	10	78	65%		2	8	8	37	55	18%
75-84	П	13	16	4	4	37	78%	П	3	5	3	17	28	29%
85+		4	4	2	1	11	73%		1	0	0	4	5	20%
	П	88	143	84	47	362	64%	П	21	52	56	168	297	25%
		24%	40%	23%	13%	100%			7%	18%	19%	57%	100%	

More flowers/shrubs, tidier shop fronts generally increases in importance with age. Street entertainment does not appear to be thought a great improvement by any age group, particularly the 65-74s and 85+ groups.

	П	More s	eating					Other					
							Grtst/						Grtst/
		Grtst	Reas.	Lmtd	Least	All	Reas	Grtst	Reas.	Lmtd	Least	All	Reas
11-15		0	0	0	0	0		0	0	0	0	0	
16-17		0	0	0	0	0		0	0	0	0	0	
18-24		0	2	0	1	3		1	0	0	0	1	
25-44		6	21	14	22	63	43%	38	1	0	0	39	100%
45-59		20	38	30	23	111	52%	49	2	1	0	52	98%
60-64		12	20	12	8	52	62%	25	2	0	1	28	96%
65-74		21	33	13	12	79	68%	37	0	0	0	37	100%
75-84	П	29	22	7	2	60	85%	11	1	0	1	13	92%
85+		6	3	1	1	11	82%	1	0	0	0	1	100%
		94	139	77	69	379	61%	162	6	1	2	171	98%
		25%	37%	20%	18%	100%		95%	4%	1%	1%	100%	

The importance of seating is strongly related to age.

A2. Alcester Town Plan Business Survey

28 Businesses in total returned surveys.

2. Type of business	No.	%
Agriculture / horticulture Food processing	0	0% 0%
Retail	4	14%
Construction Finance / business services	5 4	18% 14%
Manufacturing	6	21%
Transport	0	0%
Distribution Tourism	3 1	11% 4%
Other Services	5	18%
SIC code if known ?	28 1	100%

Other Services

Garage service & repairs Hairdresser Renting Industrial property 2 not specified

The known SIC code: Roba Metals Ltd, 3710

3. Is the firm ?	No.	%
Locally owned UK owned EU company Non-EU company	24 2 2 0 28	86% 7% 7% 0% 100 %

4. When was the firm established?

24 of the 28 businesses answered this question. Average business age was 19.2 years, with year of establishment ranging from 1944 to 2005.

5. Can you estimate broadly what proportion of your sales are :									
	No.	Ave %	Min	Max					
To customers in the Alcester area	27	23.37%	0%	100%					
To customers in the Warwickshire area	27	18.85%	0%	100%					
To customers in the West Midlands	27	14.26%	0%	100%					
To customers elsewhere in the UK	27	32.07%	0%	100%					
To customers elsewhere in the EU	27	9.07%	0%	70%					
To customer outside of the EU	27	2.37%	0%	33%					
	27	100%							

6. Location of Business			
	No.	%	

Alcester town centre	6	21%
Arden Industrial Estate	17	61%
Coughton (Turner) Industrial Estate	4	14%
Minerva Mills	0	0%
Other (Please specify)	1	4%
	28	100%

Other: Hopkins Precinct

7. How many people do you	employ	
	No.	%
0	0	0%
1-3	5	18%
4-10	12	43%
11-25	5	18%
26-50	4	14%
50-100	2	7%
100+	0	0%
	28	100%

Using midpoints and assuming 100+ employees to be 100 exact, this gives an average of 17.4 employees per business across the sample of 28.

8 What percentage of your workforce would you estimate live locally (ie within a 5 mile radius)

27 of the 28 businesses answered this question. On average 50.44% of their workforces lived within $5\ miles$.

9. Over the past 12 months has your workforce :	No.	%
Increased	14	50%
Decreased	3	11%
Remained the same	11	39%
	28	100%

10. Over the next 12 months do you anticipate your workforce will:	No.	%
Increase	17	61%
Decrease	1	4%
Remain the same	10	36%
	28	100%

11. If you had a problem filling vacancies over the last 12 months, was it		
because	No.	%
	1	8%
Lack of applicants with required qualifications / skills	8	67%
Lack of applicants with required experience	7	58%
Lack of suitable candidates / basic ability	9	75%
Unsociable hours	0	0%
Transport	1	8%
Other	0	0%
No. of businesses responding to this question:	12	

12. How do you advertise your job vacancies	No.	%
Job Centre	7	28%
Word of mouth	12	48%
Local press	15	60%

County press	2	8%
National press	1	4%
Other	7	28%
No. of businesses responding to this question:	25	

Other

Agency

Depends what for: whse staff - use agency & take on permanent if OK. For office staff tend to use recruitment agencies. Have doubled in size recently.

employment agencies

Health Service Journal

School/college leavers

Shop Window

Website & recruitment companies

13. Over the next 10 years are you likely to enlarge your premises?	No.	%
Yes	12	46%
No	14	54%
	26	100%

14. If no, do you wish to relocate to another site?	No.
In Alcester	5
Within Stratford Upon Avon District?	0
Elsewhere ?	0

15. What are the major constraints on the expansion of your business?	No.	%
Finance	6	24%
Premises	11	44%
Finding clients	5	20%
Marketing	1	4%
Planning	2	8%
Labour Supply	4	16%
Parking	2	8%
Crime / security	1	4%
Other (please specify).	5	20%
No. of businesses responding to this question:	25	

Other (please specify).

Don't wish to expand

Our premises are indeed limited: not having the A435 bypass also does not help. However, the single largest constraint is finding highly skilled traders

Size of market

The Government!

There is a shortage of land for expanding the existing industrial areas

Appendix A3

Abbreviations used

SDC Stratford on Avon District Council
WCC Warwickshire County Council
ATC Alcester Town Council
ACPT Alcester Community Police Team
PCT Primary Care Trust
PACT Partners and Communities Together

(In the light of the recent flooding a further survey may be necessary, particularly with Town Centre businesses and residences)

Page	Issue	Action	Partners	Review
No.				Frequency
	ESSENTIAL SERVICES			
	Police			
4	Police Station should be open 24	Raise with Police	ATC/ACPT/PACT	12 months
	hours a day			
4	Insufficient Police presence in the	Raise with Police	ATC/ACPT/PACT	6 months
	town			
4	Anti-social behaviour	Improve Police presence	ATC/ACPT/PACT	3 months
4	Transport provision to hospitals not	Raise with PCT/Volunteer Groups	ATC/SDC/Volunteer	6 months
	poob		Groups	
4	Flooding and drainage problems	Problems already identified need to be	ATC/WCC/SDC/Environ	3 months
		addressed. Refer to SDC Drainage Forum	ment Agency	
	Waste and Recycling			
4	Insufficient recycling facilities in the	Identify possible sites and press SDC	ATC/SDC	6 months
	town	for collection		
	Health and Welfare			
2	Problems with access to doctors	Raise with local doctors	ATC/Doctors/PCT	6 months
5	Problems with access to hospitals	Raise with PCT	ATC/PCT	6 months
2	Problems with access to NHS dentist	Raise with local practices	ATC/Dentists/MP	6 months
2	Home help, counselling and	Raise with local doctors/WCC/ PCT	ATC/PCT/Doctors	6 months
	physiotherapy facilities need			
	Improving			

Page	Issue	Action	Partners	Review
NO.				rrednency
	Education			
2	Adult education should be improved	Establish what is needed and raise with WCC	ATC/WCC	12 months
2	After school clubs and holiday play schemes should be improved	Raise with WCC and providers	ATC/WCC/Providers	6 months
	Community			
2	Facilities for 17-25 age group poor	Raise with 'Vision for Alcester' and with providers	ATC/Vision for Alcester/SDC/WCC	6 months
7	Facilities for up to 16 age group poor	Raise with 'Vision for Alcester' and raise with providers	ATC/Vision for Alcester/SDC/WCC	6 months
œ	Poor state of pavements	Raise with WCC	WCC	3 months
∞	Problems with speeding traffic	Raise with WCC/Police	WCC/Police	3 months
8	Requirement for more sheltered and adapted housing	Raise with SDC/WCC	SDC/WCC	6 months
	Community Life			
o	Request for more flowers and planting in public areas	Raise with SDC and Alcester in Bloom	ATC/SDC/Alcester in Bloom	12 months
<u></u>	Lacking a swimming pool	Raise with SDC	SDC	12 months
	Housing			
-	Need for low-cost and rented	Discuss with providers	SDC/Housing	6 months
	section)	contact and re nousing needs survey	Association/Providers	
	Community Safety			
7	Certain areas in the town are considered unsafe	Discuss with Police	ATC/PACT	3 months

Employers Problems with finding suitable employers and raise with local employers employers employers and raise with local employers employers and raise with local employers employers and chamber of Trade employers and Chamber of Trade skills(experience/abilities) Problems with enlarging premises or relocating in Alcester due to lack of available sites Make Alcoster more attractive to solution and tourists Make Alcoster more attractive to SDC/Better Welcome SDC/Better Welcome Arailable sites Make Alcoster more attractive to ATC to consider options. Raise with ATC/SDC/Tourist Boa visitors and tourists PARKING, TRAFFIC AND FOOTPATHS PARKING, TRAFFIC AND FOOTPATHS PARKING TRAFFIC AND FOOTPATHS FOOTPATHS PARKING TRAFFIC AND FOOTPATHS FOOTPATHS PARKING TRAFFIC AND FOOTPATHS FOOTPA	Page	Issue	Action	Partners	Review
Identify issues and raise with local employers and Chamber of Trade Contact employers and raise with SDC (Planning Department) ATC to consider options. Raise with SDC/Better Welcome additional parking facilities and residents parking schemes Discuss with SDC Discuss with WCC/Police Raise maintenance with WCC		ECONOMY			i icqueiley
Identify issues and raise with local employers and Chamber of Trade Contact employers and raise with SDC (Planning Department) ATC to consider options. Raise with SDC/Better Welcome Continue discussions on providing additional parking facilities and residents parking schemes Discuss with SDC Discuss with WCC/Police Raise maintenance with WCC		Employers			
Contact employers and raise with SDC (Planning Department) ATC to consider options. Raise with SDC/Better Welcome Continue discussions on providing additional parking facilities and residents parking schemes Discuss with SDC Discuss with WCC/Police Raise maintenance with WCC		Problems with finding suitable	Identify issues and raise with local	ATC/local employers	6 months
Contact employers and raise with SDC (Planning Department) ATC to consider options. Raise with SDC/Better Welcome Continue discussions on providing additional parking facilities and residents parking schemes Discuss with SDC Discuss with WCC/Police Raise maintenance with WCC		employees (lacking skills/experience/abilities)	employers and Chamber of Trade	/Chamber of Trade	
(Planning Department) ATC to consider options. Raise with SDC/Better Welcome Continue discussions on providing additional parking facilities and residents parking schemes Discuss with SDC Discuss with WCC/Police Raise maintenance with WCC		Problems with enlarging premises or	Contact employers and raise with SDC	ATC/Employers/SDC	12 months
ATC to consider options. Raise with SDC/Better Welcome Continue discussions on providing additional parking facilities and residents parking schemes Discuss with SDC Discuss with WCC/Police Raise maintenance with WCC		relocating in Alcester due to lack of available sites	(Planning Department)		
SDC/Better Welcome Continue discussions on providing additional parking facilities and residents parking schemes Discuss with SDC Discuss with WCC/Police Raise maintenance with WCC		Make Alcester more attractive to	ATC to consider options. Raise with	ATC/SDC/Tourist Board	12 months
Continue discussions on providing additional parking facilities and residents parking schemes Discuss with SDC Discuss with WCC/Police Raise maintenance with WCC		visitors and tourists	SDC/Better Welcome		
Continue discussions on providing additional parking facilities and residents parking schemes Discuss with SDC Discuss with WCC/Police Raise maintenance with WCC		PARKING, TRAFFIC AND			
Continue discussions on providing additional parking facilities and residents parking schemes Discuss with SDC Discuss with WCC/Police Raise maintenance with WCC		FOOTPATHS			
Continue discussions on providing additional parking facilities and residents parking schemes Discuss with SDC Discuss with WCC/Police Raise maintenance with WCC		Parking			
additional parking facilities and residents parking schemes Discuss with SDC Discuss with WCC/Police Raise maintenance with WCC		Lack of parking in the town	Continue discussions on providing	ATC/SDC	12 months
Discuss with SDC Discuss with WCC/Police Raise maintenance with WCC			additional parking facilities and		
Discuss with SDC Discuss with WCC/Police Raise maintenance with WCC			residents parking scrientes		
Discuss with WCC/Police Raise maintenance with WCC		Traffic			
Discuss with WCC/Police Raise maintenance with WCC		Parking/vehicle/pedestrian conflicts	Discuss with SDC	ATC/SDC/WCC	6 months
Raise maintenance with WCC		Speeding/more speed control	Discuss with WCC/Police	ATC/WCC/Police/PACT	6 months
Raise maintenance with WCC		measures			
Raise maintenance with WCC		Roads and Footpaths			
disabled		Pavements poor particularly for the	Raise maintenance with WCC	WCC	6 months
		disabled			

>										
Review Frequency		6 months								
Partners		ATC/SDC								
Action		Raise with SDC (Planning Department) ATC/SDC								
Issue	ENVIRONMENT	Need to identify sites for future housing needs (eg Moorfield School	site)							
Page No.		15								

This page has been left intentionally blank

Abbreviations used

SDC	Stratford on Avon District Council
WCC	Warwickshire County Council

ATC Alcester Town Council

ACPT Alcester Community Police Team

PCT

Primary Care Trust Partners and Communities Together **PACT**

(In the light of the recent flooding a further survey may be necessary, particularly with Town Centre businesses and residences)

Page No.	Issue	Action	Partners	Urgency	Timescale	Review Frequency		
	ESSENTIAL SERVICES							
	Police							
4	Police Station should be open 24 hours a day	Raise with Police to provide a better communication facility using PACT facility	ATC/ACPT/PACT	Medium	Already progress	in	12 months	
4	Insufficient Police presence in the town	the town improve confidence and continue to support Neighbour Watch			Already progress	in	6 months	
4	Anti-social behaviour	Improve Police presence and surveillance facility	ATC/ACPT/PACT	High	Already progress	in	3 months	
4	Transport provision to hospitals not good	Raise with PCT/Volunteer Groups	ATC/SDC/ CVS Volunteer Groups Ref Community Hospital review	Medium	Already progress	in	6 months	
4	Flooding and drainage problems	Problems already identified need to be addressed. Refer to SDC Drainage Forum and Community Resilience	ATC/WCC/SDC/ Environment Agency /Severn Trent Water	High	Already progress	in	3 months	
	Waste and Recycling							
4	Insufficient recycling facilities in the town	Identify possible sites and press SDC for collection	ATC/SDC (review new collections)		Already progress	in	6 months	
	Health and Welfare							
5	Problems with access to doctors	Raise with local doctors (New Community Hospital review)	ATC/Doctors/PCT	Medium	Already progress	in	6 months	
5	Problems with access to hospitals	Raise with PCT (New Community Hospital Review)	ATC/PCT				6 months	

Page No.	Issue	Action	Partners	Urgency	Timescale	Review Frequency
	Education					
5	Adult education should be improved	Establish what is needed and raise with WCC – Set up local community Steering Group	ATC/WCC/SDC	Long	5 years	12 months
5	After school clubs and holiday play schemes should be improved	Raise with WCC and providers. Contact Vision for Alcester re. SDC new play strategy	ATC/SDC/WCC/ Providers	Medium to Long	2 years	6 months
	Community					
7	Facilities for 17-25 age group poor	Raise with 'Vision for Alcester' and with providers (Urgent youth club provision needed) - MATG	ATC/Vision for Alcester/SDC/WCC	High	1 year	6 months
7	Facilities for up to 16 age group poor	Raise with 'Vision for Alcester' and raise with providers - MATG	ATC/Vision for Alcester/SDC/WCC	Medium	1-2 years	6 months
8	Poor state of pavements	Raise with WCC	WCC	High	Already in progress	3 months
8	Problems with speeding traffic	Raise with WCC/Police /PACT	WCC/Police	High	Already in progress	3 months
8	Requirement for more sheltered and adapted housing	Raise with SDC/WCC Especially Local Development Framework	SDC/WCC/SWHA	Medium to Long	1 year	6 months
	Community Life					
9	Request for more flowers and planting in public areas	Raise with SDC and Alcester in Bloom	ATC/SDC/Alcester in Bloom	Long	2 years	12 months
9	Lacking a swimming pool	Raise with Local Schools, and SDC (who have no policy to supply one)	SDC	Long	2 years	12 months
	Housing					
11	Need for low-cost and rented accommodation (see environment section)	Discuss with providers. Contact SDC to discuss housing needs (Local Development Framework)	SDC/Housing Association/ Providers	Long	2 years	6 months

Page No.	Issue	Action	Partners	Urgency	Timescale	Review Frequency
	Community Safety					•
11	Certain areas in the town are considered unsafe	See 4 – Essential Services		High	Already in progress	3 months
	ECONOMY					
	Employers					
13	Problems with finding suitable employees (lacking skills/experience/abilities)	Identify issues and raise with local employers and Chamber of Trade – SDC Vision for Alcester	ATC/local employers /Chamber of Trade	Medium	1 year	6 months
13	Problems with enlarging premises or relocating in Alcester due to lack of available sites	Contact employers and raise with SDC (Planning Department – Local Development Framework)	ATC/Employers/ SDC	Long	2 years	12 months
13	Make Alcester more attractive to visitors and tourists	ATC to consider options. Raise with SDC (Vision for Alcester)/Better Welcome	ATC/SDC/Tourist Board	Long	2 years	12 months
	PARKING, TRAFFIC AND FOOTPATHS					
	Parking					
14	Lack of parking in the town	Continue discussions on providing additional parking facilities and residents parking schemes – Better Welcome/ SDC Vision for Alcester	ATC/SDC	Long	2 years	12 months
	Traffic					
14	Parking/vehicle/pedestrian conflicts	Discuss with WCC – set up local steering group to identify problem areas	ATC/SDC/WCC	Medium	6 – 12 months	6 months
14	Speeding/more speed control measures	Discuss with WCC/Police/PACT	ATC/WCC/Police/P ACT	Medium to Long	1 year	6 months

Page	Issue	Action	Partners	Urgency	Timescale	Review
No.						Frequency
	Roads and Footpaths					
14	Pavements poor particularly for the disabled	Raise maintenance with WCC	WCC	High	Already in progress	6 months
	ENVIRONMENT					
15	Need to identify sites for future housing needs (eg Moorfield School site)	Raise with SDC (Planning Department – Local Development Plan) See also 11 - Housing	ATC/SDC/SWHA	Long	2 years	6 months

This page has been left intentionally blank